

International Yacht Club

P.O. Box 75339 RPO White Rock Surrey, BC V4A 0B1 Canada Region: Northern Inland Waters BC Canada





Club Information

Commodore

Norm Root

slvrnblkraiders@hotmail.com

604 897 1167

Club Contact

Phone: Port Captain Bruce Blandy 778-580 5952

Email: iycbc.ca@gmail.com
WEB page: https://www.iycbc.ca

Local Area

Laundry: Yes

Restaurants: Restaurants, bars, groceries, & hardware in

Blaine, WA.

Transportation:

Local Marine Services

Name: Blaine Marine Services/Walsh Marine Services

Phone:

Pump-Out: Yes Fuel: Yes Haul-Out: Yes VHF Channel: 68 Chandlery: Yes

Other Information: Vessel repair facilities at marina. Chandlery, mechanical + electrical repairs in Blaine, WA.

Moorage

Moorage is with: Marina

GPS: 48° 59.50' N 122° 45.90' W

Location: Drayton Harbor - Semiahmoo Bay - Blaine Marina is the first entrance to port and is marked by a red

triangle.

Dockage: 190' total - for 3 boats

Restricted Dates:

Boater's Contact: Roland Contact Phone: 360-647-6176 Time Limit: 2 separate / month

Rafting: Not Allowed

Terms: If entering from Canada, clear customs at Pt Roberts. Vessels entering Canada customs clearance is

avail at the White Rock pier in Semiahmoo Bay.

Facility Comments:

Power: 30A

WiFi:

Water on dock: Yes Restrooms Yes Showers: Yes

Alternative Mooring Options: Anchorage

Alternative Mooring Notes: anchorage in Bay between break water and Semiahmoo Resort. Exposed to SE and

SW winds.



Burrard Yacht Club

10 Gostick Place North Vancouver, BC V7M 3G3 Canada Region: Vancouver Area BC Canada



Club Information

Commodore

Conor Shankey

Club Contact

Phone: 604-988-0817

Email: info@burrardyachtclub.com

WEB page: https://www.burrardyachtclub.com

Club House

Hours: Monday - Friday 8:30 - 4:30

Comments:

Local Area

Laundry: Yes

Restaurants: Within walking distance - restaurants &

shopping malls.

Transportation: Local buses & Seabus to Vancouver.

Local Marine Services

Name: Phone:

Pump-Out: No Fuel: Yes Haul-Out: Yes

VHF Channel: none monitored

Chandlery: Yes

Other Information: Fuel barge 1 km south of club.

Moorage

Moorage is with: Yacht Club

GPS: 49° 18.648' N 123° 05.457' W

Location: North Vancouver - West of Mosquito Creek Marina. Reciprocal privilegesdo not extend to BYC

outstations.

Dockage: Assigned to vacant slips.

Restricted Dates:

Boater's Contact: James Nelson **Contact Phone:** 604-988-0817 ext. #2

Time Limit: 24 hours free (\$1/ft after) 7 night maximum

per year (unless approval of staff captain).

Rafting: Not Allowed

Terms: Report to Clubhouse/workshop after tied up. **Facility Comments:** Key for gate/facilities. Phone (local

calls free), Ice, Garbage & trading library.

Power: 30A WiFi: Yes

Water on dock: Yes Restrooms Yes Showers: Yes

Alternative Mooring Options: Marina

Alternative Mooring Notes: usually have plenty of slips

available



Crescent Beach Yacht Club

12555 Crescent Road South Surrey, BC V4A 2V4 Canada Region: Vancouver Area BC Canada





Club Information

Commodore

Oscar Kristoff 604-538-9559

Club Contact

Phone: 604-538-9559

Email: cbycevents@gmail.com
WEB page: https://www.cbyc.info

Club House

Hours: Clubhouse is above marina store **Comments:** Open Thurs. - Sun. (aft. - evening)

Local Area

Laundry: Yes

Restaurants: Restaurant & Store within 15 min. walk **Transportation:** BC Transit. Go online to get schedule

Local Marine Services

Name: Phone:

Pump-Out: Yes Fuel: Yes Haul-Out: Yes VHF Channel: 66 Chandlery: Yes

Other Information: On-site marine repairs also available.

Moorage

Moorage is with: Marina

GPS: 49° 03.417' N 122° 52.051' W

Location: Bridge 69 need to open for passage - Contact bridge operator on VHF 66 or give 3 blasts on horn. Can

also phone 604-538-3233

Dockage: Members' vacant slips.

Restricted Dates: Boater's Contact:

Contact Phone: 604-538-9666 Time Limit: 2 nights free Rafting: Not Allowed

Terms: Dockmaster assigns slips. Can clear customs at

gas dock first.

Facility Comments: Contact clubhouse for Wi Fi

password.

Power: 15A,20A

WiFi: Yes

Water on dock: Yes Restrooms Yes Showers: Yes

Alternative Mooring Options: None



False Creek Yacht Club

1661 Granville Street — 1661 Granville Street - 3rd floor Vancouver, BC V6Z 1N3 Canada

Region: Vancouver Area BC Canada



Club Information

Commodore

Gerry Prefontaine

commodore@fcyc.com

Club Contact

Phone: 604-682-3292 ext 123

Email: fcyc@fcyc.com

WEB page: https://www.fcyc.com

Club House

Hours: Wed-Fri. (hours vary). Bar & lounge with full

meals.

Comments: -Club Lounge on 3rd floor of nearby building -

Free wireless internet in lounge.

Local Area

Laundry: Yes

Restaurants: Nearby
Transportation: Nearby

Local Marine Services

Name: nearby on Granville Island

Phone:

Pump-Out: Yes

Fuel: Yes Haul-Out: Yes VHF Channel: 66A

Chandlery: Yes

Other Information: -Haul-out, fuel and chandlery

nearby. -Pump-out \$ at FCYC dock.

Moorage

Moorage is with: Yacht Club

GPS: 49 ° 16.40' N 123 ° 08.30' W

Location: North side of False Creek. Check-in @ Vancouver Boating Welcome Centre under Granville St

Bridge.

Dockage: Depends on available vacant member slips, and subject to maximum three (3) reciprocal boats in the

Marina concurrently.

Restricted Dates: Sailpast
Boater's Contact: dock master
Contact Phone: 604-648 2628

Time Limit: -Free 1 night per season (May to September). -Availability depending on vacant FCYC members' slips at time of arrival, and subject to maximum three (3) reciprocals in the Marina at any one time. -

Rafting: Not Allowed

Terms: Reservations are not allowed. Check availability

on arrival.

Facility Comments: -\$100 key deposit. -Wireless internet available on the dock. -Free WIFi available in the lounge - Make use of club lounge facilities on 3rd floor of nearby building

Power: 15A,30A

WiFi: Yes

Water on dock: Yes Restrooms Yes Showers: Yes

Alternative Mooring Options: Anchorage

Alternative Mooring Notes: Anchor nearby in False Creek. Register with the Welcome Centre to obtain permit

before anchoring.



Royal City Yacht Club

P.O. Box #330 — 104 - 1015 Columbia Street New Westminster, BC V3M 6V3 Canada Region: Vancouver Area BC Canada



Club Information

Commodore

Mark Garland

MLGarland@telus.net

604-525-2724

Club Contact

Phone: 6045252724 Mark Garland Email: MLGarland@telus.net

WEB page: https://http://royalcityyachtclub.com/

Local Area

Laundry: Yes

Restaurants: Rusty Anchor Pub. Short dinghy ride to town Ladner on Fraser R. Visit Reifel Bird Sactuary & historic Ladner. Shopping & liquor 1 - 2 miles away.

Transportation: Delta taxi 604-943-1111

Local Marine Services

Name: Phone:

Pump-Out: Yes

Fuel: Yes Haul-Out: Yes VHF Channel: 66A Chandlery: Yes

Other Information: Full Service Marina with marine

technician available.

Moorage

Moorage is with: Marina

GPS: 49° 06.869' N 123° 04.618 W

Location: South Arm of the Fraser River - 9 miles from ocean - On Deas Slough. In Delta - in community of

Ladner.

Dockage: 100' - max vessel length 60'

Restricted Dates:

Boater's Contact: Grace Bukowsky - General Mgr.

Contact Phone: 604-946-1244 (ext 0) Time Limit: 24 hours - 2 days/year.

Rafting: Not Allowed

Terms: Call in advance. Dockside depth 10'.

Facility Comments: Phone available

Power: 30A WiFi: Yes

Water on dock: Yes Restrooms Yes Showers: Yes

Alternative Mooring Options: Anchorage

Alternative Mooring Notes: Usually lots of reciprocal

space available.



Vancouver Rowing Club

PO Box 5206 — 450 Stanley Park Drive Vancouver, BC V6B 4B3 Canada

Region: Vancouver Area BC Canada



Club Information

Commodore

Stephen Barbour **Club Contact**

Phone: 604-687-3400

Email: office@vancouverrowingclub.ca

WEB page: https://http://www.vancouverrowingclub.ca

Club House

Hours: Office: Mon-Fri 0900-1900 Sat&Sun 1000-1600.

Members Bar: Tues-Sun.

Comments: One of the heritage buildings in Vancouver

Local Area

Laundry: No

Restaurants: Many within walking distance

Transportation: Bus service

Local Marine Services

Name: Wright Mariner Supply & Yacht Services

Phone: (604) 682-3788

Pump-Out: No Fuel: No

Haul-Out: No **VHF Channel: Chandlery:** Yes

Other Information: Fuel nearby on floating barge at entrance to Coal Harbour. Pump out at every slip.

Moorage

Moorage is with: Yacht Club

GPS: 49° 17.779' N 123° 08.031' W

Location: Guest Dock near clubhouse. See "Linked

Page".

Dockage:

Restricted Dates:

Boater's Contact: Michelle Contact Phone: 604-687-3400

Time Limit: VRC will match what the reciprocal club offers, up to a maximum of two days free. Add'l at \$1.50/ft/day. Maximum stay 7 days. Longer possible if

space permits. Reservations recommended.

Rafting: Not Allowed

Terms: Dock at guest dock & go to office for berth. Power

available \$3/day. Pump-out available at every slip.

Facility Comments: \$50 deposit required for access fob. Ice. Garbage shed. No charcoal BBQs on docks. Laundry

within 15 min. walk.

Power: 20A,30A

WiFi: Yes

Water on dock: Yes Restrooms Yes Showers: Yes

Alternative Mooring Options: Marina

Alternative Mooring Notes: Royal Vancouver Yacht Club Coal Harbour Marina Bayshore West Marina



Canadian Forces Sailing Assoc.

1001 Maple Bank Road Victoria, BC V9A 4M2 Canada Region: Islands BC Canada



Club Information

Commodore

Christopher Maier

commodore@cfsaesq.ca

Club Contact

Phone: 250-385-2646 Bar (closed Mon), 250-385-8873

Office (open Tues. & Thurs.)

Email: manager@cfsaesq.ca

WEB page: https://http://www.cfsaesq.ca/

Club House

Hours: Clubhouse opens 1600 Tuesday - Friday 1400-1900 Saturday. 1400-1900Sunday except Race Sundays

1200

Comments:

Local Area

Laundry: Yes Restaurants: Yes

Transportation: Local buses near.

Local Marine Services

Name: Phone:

Pump-Out: No Fuel: No

Haul-Out: No

VHF Channel: 10 Port Security

Chandlery: No **Other Information:**

Moorage

Moorage is with: Yacht Club **GPS:** 48° 26.29 N 123° 26.05' W

Location: Guest dock at end of main float marked by blue bull rail - both sides. May be directed to a vacant berth. Slips are inside of barrier barges. Enter around east or west of barges to visitor slips.

Dockage: 70ft total for 2 to 4 boats. FCFS. Maximum

boat size is 40 feet Restricted Dates:

Boater's Contact: Pierre Berube

Contact Phone: 250-385-2467 Foreshore /250-385-2646

Bar

Time Limit: First 2 days free. (Add'l @ \$.50/ft. for 7 more days twice yearly but not consecutively. Boats not to be left unattended overnight. No reciprocal available June 7,8,9, 2013.

Rafting: Not Allowed

Terms: REQUIRED to Call Port Security on VHF 10 prior to entering & leaving Esquimalt Harbour. Keep yellow buoys to starb'd on entering. Naval Guard Vessels may challenge. Fill out reciprocal registration avilable at head of ramp or clubhouse.

Facility Comments: See Duty Bartender or Foreshore Attendant for Gate Code. Showers & washrooms at clubhouse. Free WiFi Electrical connection is free. Fly your club burgee. Boat not to be left unattended overnight

Power: 15A WiFi: Yes

Water on dock: Yes Restrooms Yes Showers: Yes

Alternative Mooring Options: Marina

Alternative Mooring Notes: Nearby marinas in Victoria

Inner Harbour



Deep Bay Yacht Club

Box 169 Bowser, BC V0R 1G0 Canada Region: Islands BC Canada





Club Information

Commodore

Derrick Ward

commodore@dbyc.ca

250-752-9076

Club Contact

Phone: 250-757-2000 - Don Manness or Charlie Cropper

250-335-1903

Email: commodore@dbyc.ca
WEB page: https://www.dbyc.ca

Club House

Hours: Floating Clubhouse is locked except for meetings

and social events.

Comments: Clubhouse decks & BBQ available for reciprocals. May use clubhouse w prior permission of

DBYC executive.

Local Area

Laundry: No

Restaurants: Cafe & store at marina. Village of Bowser is 1 hour walk. Grocery store will give ride back to marina.

Transportation: May be able to catch bus or get ride with

local.

Local Marine Services

Name: Phone:

Pump-Out: Yes

Fuel: No Haul-Out: No VHF Channel: Chandlery: No

Other Information: Boat grid available. Pre-book with

wharfinger Daniel Wild 250-757-9331.

Moorage

Moorage is with: Yacht Club

GPS: 49° 27.953' N 124° 43.619' W

Location: Tie up temporarily on East side of clubhouse &

check list for available reciprocal slips.

Dockage: Phone ahead Restricted Dates: Boater's Contact:

Time Limit: 1 night/year. Add'l nights @ \$0.50/ft.

arranged w marina manager.

Rafting: Not Allowed

Terms: Instructions posted at floating clubhouse

(flagstaff) w list of available reciprocal berths. Register w

marina manager.

Contact Phone:

Facility Comments: Toilet & coin operated showers in

new grey cement block building at foot of wharf.

Power: 15A WiFi: No

Water on dock: Yes Restrooms Yes Showers: Yes

Alternative Mooring Options: Marina

Alternative Mooring Notes: Deep Bay Private Marina Facility 250-757-8664 / 250-830-8589 (cell) Deep Bay

Harbour Authority 250-757-9331 Robert



Nanaimo Yacht Club

400 Newcastle Avenue Nanaimo, BC V9S 4J1 Canada Region: Islands BC Canada



Club Information

Commodore Rob Wiebe

Club Contact

Phone: 250-754-7011 Email: nyc@nanaimoyc.ca

WEB page: https://www.nanaimoyc.ca

Club House

Hours: Look for posted Notices

Comments:

Local Area

Laundry: Yes

Restaurants: Many restaurants & stores available. Thrifty's Foods will deliver. Map with walking distances available at the NYC office. Check out what is happening

in Nanaimo at www.tourismnanaimo.com

Transportation: Taxi, bus, car rental. See office for

details.

Local Marine Services

Name: See office for listings or suggestions.

Phone:

Pump-Out: Yes

Fuel: Yes Haul-Out: Yes VHF Channel:

Other Information:

Chandlery: Yes

Moorage

Moorage is with: Yacht Club

GPS: 49° 10.669' N 123° 56.395' W

Location: Nanaimo Yacht Club

Dockage: 400' (Max Vessel length 60') April - Oct. outside east & south breakwater. Max length 60'

Restricted Dates:

Boater's Contact: Main Office / Rusty Kostka -

Operations Manager

Contact Phone: 250-754-7011

Time Limit: Reciprocal moorage is available year round at the club. First night free then \$0.75 /foot summer, \$0.50 /foot winter. \$5.00 Service & Utility fee / night. Max. 5

nights stay / month. Gate key deposit \$20.00.

Rafting: Not Allowed

Terms: Must show proof of \$1,000,000 Insurance minimum liability coverage and yacht club card when registering. WiFi password available at office. Ice avail. Upon arrival, first look for moorage on the outside of K and L floats. If no space is available proceed to the "visitor check-in zone" in Newcastle Channel marked by yellow paint, approximately 45 feet in length, situated at the southern end of H dock for temporary tie up. This will allow visitors to dock, contact staff, and with assistance be allocated an inside space, if available. Reciprocal Moorage is available on a a first come, first served basis. Sorry, no reservations. Depth 10-30 ft. Check-out @ noon.

Facility Comments: Garbage, returnable beverage container, Recyclable mixed item bin are provided by NYC.

Power: 30A WiFi: Yes

Water on dock: Yes Restrooms Yes Showers: Yes

Alternative Mooring Options: Mooring

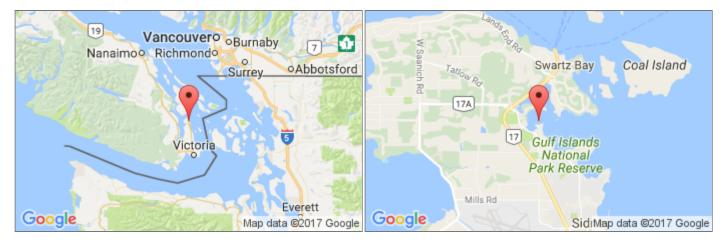
Balls, Anchorage, Marina

Alternative Mooring Notes: Nanaimo Boat Basin or anchorage at Newcastle Marine Park. Additional paid moorage at various marinas along Newcastle Channel.



Sidney North Saanich Yacht Club

P.O. Box 2521 — 1949 Marina Way Sidney, BC V8L 4B9 Canada Region: Islands BC Canada



Club Information

Commodore

Cathy Harris

commodore@snsyc.ca

Club Contact

Phone: 250-656-4600 Email: info@snsyc.ca

WEB page: https://www.snsyc.ca

Club House

Hours: Bar Open: Wed - Fri from 4 pm, Sat from noon, and Sun from 10 AM. Kitchen open same hours except closes at 4 PM on Sundays. Dinners Wed - Sat. Light

meals whenever kitchen is open.

Comments: The Club House has a restaurant for casual

dining, a bar, a sun deck with spectacular views.

Reciprocal washrooms are located in the basement which can be accessed by key codes supplied at the bar.

Local Marine Services

Name: 4 local marinas with fuel and haul-out

Phone:

Pump-Out: Yes

Fuel: Yes Haul-Out: Yes

VHF Channel: Chandlery: Yes

Other Information: See "Information for Visitors" pamphlet available at dock or clubhouse for info on above. Customs clearance available at Van Isle Marina fuel dock, immediately to port on entering Tsehum Harbor. Tie up, then phone 888-226-7277 from phone booth.

Local Area

Laundry: No

Restaurants: Town of Sidney is a short walk plus a 10-minute bus ride away. See "Information for Visitors" pamphlet available at dock or clubhouse for more info.

Transportation: Regular bus service or Taxi 250-656-

1111

Moorage

Moorage is with: Marina

GPS: 48° 40.40' N 123° 25.02' W

Location: Western side of Tsehum Harbour - Blue Heron Basin - North of Sidney. The reciprocal dock is located immediately behind the rock breakwater. SNSYC owns the dock, which is located in North Saanich Marina.

Dockage: 260'

Restricted Dates: 30 March to 2 April for Patos Race, 4-

7 May for Opening Day

Boater's Contact: None, see Instructions link below for

more information.

Contact Phone: 250-656-4600

Time Limit: Three nights/month. \$5.00 first night to cover power and showers. \$5 plus \$0.75/ft. second and third

nights.

Rafting: Not Allowed

Terms: No reservations accepted. Register at cubicle on dock then at bar, in the club house. Use west side of dock only. Starboard tie if bow in. One small boat (20' max) can tie across the end of the dock. Stay in marked channel when approaching breakwater. Controlling depth in channel is 2 metres at zero tide. Rafting is not usually allowed.

Facility Comments: Scenic restaurant open Wed-Sun with dinners Wed-Sat. Welcoming bar open Wed-Sun. Free internet wireless at dock, Shaw Go-Wifi. Also within SNSYC clubhouse. Laundry across harbour.

Power: 15A WiFi: Yes

Water on dock: Yes Restrooms Yes Showers: Yes

Alternative Mooring Options: Anchorage

Alternative Mooring Notes: Anchorage can be found at

Sidney Spit, Gulf Islands National Park Reserve.



Anacortes Yacht Club

611 Rotary Park Lane — 611 Rotary Park Lane Anacortes, WA 98221 USA

Region: Northern Inland Waters WA USA





Club Information

Commodore

John Wilkinson

Wilkinson.JohnR@gmail.com

713-806-0636

Club Contact

Phone: 360-293-5277

Email: info@anacortesyachtclub.com

WEB page: https://www.anacortesyachtclub.org

Club House

Hours: Open Fridays at 17:30 for social hour. Second Friday monthly meetings. Fourth Fridays \$5 dinner night.

Summers open Wednesdays after racing.

Comments: NE end of Cap Sante Boat Haven - near P &

Q docks.

Local Area

Laundry: Yes

Restaurants: Near

Transportation: SKAT (Skagit Transit bus), Merts Taxi,

Rental cars available in town.

Local Marine Services

Name: Phone:

Pump-Out: Yes Fuel: Yes Haul-Out: Yes VHF Channel: 66A

Chandlery: Yes

Other Information:

Moorage

Moorage is with: Marina

GPS: 48° 30.750′ N 122° 36.300' W

Location: End of O dock.

Dockage: End of "O", Max available 83 feet.

Restricted Dates: 31 March - 2 April for Tulip Regatta participants 22 June - 25 June for Windermere Regatta 29

June - July 2 for SC27 Nationals **Boater's Contact:** Harbormaster

Contact Phone: 360-293-0694 / 360-661-5000 (after

hours)

Time Limit: April - Sept - 2 nights/month - 6 days/year max. / Oct. - March -Limited recipr. Call in advance.

Rafting: Required

Terms: 2 slips - "O" 91 (50 ft. max.) & "O" 98 (33 ft. max). No reservations, first come first served. Sign in at the kiosk and fly your burgee. Rafting must be permitted to 2 abreast limit, no overhang into fairway. Electrical hook up available for \$5.00 per night. See kiosk.

Facility Comments:

Power: 30A WiFi: Yes

Water on dock: Yes Restrooms Yes Showers: Yes

Alternative Mooring Options: Marina



Bellingham Yacht Club

2625 So. Harbor Loop Drive Bellingham, WA 98225 USA Region: Northern Inland Waters WA USA





Club Information

Commodore

Neil Bennett

commodore@byc.org

360-733-7390

Club Contact

Phone: 360-733-7390

Email: commodore@byc.org
WEB page: https://www.byc.org

Club House

Hours: 5p-9p Tues - Fri

Comments: Bar & Lounge "Fri@Five" (1st & 3rd Fridays) Wednesday Burgers & Brew Thursday Carne Asada Taco Night Guests must be signed in by a BYC member and

wear name badge

Local Area

Laundry: Yes

Restaurants: Americas Cup Coffee (360)594-4660, Web

Locker Restaurant (360)676-0512, Nikki's Bar &

Restaurant (360)332-2505,

Transportation: Taxi - Yellow Cab 360-733-8294 (TAXI)

Local Marine Services

Name: Seaview North Boatyard

Phone: (360) 676-8282

Pump-Out: Yes Fuel: Yes

Haul-Out: Yes VHF Channel: N/A Chandlery: Yes

Other Information: Full-service Port. Redden Marine Supply (360) 733-0250, LFS Marine Supplies (360) 734-3336, Squalicum Canvas & Sail Repair (360)733-4353, Top-to-Bottom Dive Marine Services (360)671-7022, San Juan Electronics (360)733-6264, Tri-County Dies

Moorage

Moorage is with: Yacht Club

GPS: 48 ° 45.448' N 122 ° 30.305' W **Location:** Guest Dock in front of Clubhouse.

Dockage: 100' total for 2 - 4 boats

Restricted Dates: Opening Day - 1st Saturday in May, Bellingham Youth Regatta - Aug 9-10, 2014, PITCH Regatta - Labor Day Weekend 2014, PAC RIM Regatta -Sept 7-13, 2014, Dale Jepson One Design Regatta - Sept

19-21, 2014

Boater's Contact: Steve Hayward **Contact Phone:** 206-850-9017

Reimursement: N/A Time Limit: 3 days Rafting: Not Allowed

Terms: First come first served basis. Moorage envelopes available at east end of dock near ramp. The first night's moorage is free; thereafter, the moorage is \$.50/foot per night. Power on the dock is \$5.00 per day for each day used. Moorage is limited to three days except by special arrangement.

Facility Comments: Shower & Restrooms at top of ramp Propane, 4000 lbs lifts, boat ramp. All Local Facilities available from Squalicum Harbor. 24 hr Harbor Office & Gate Codes 360-739-8131

Power: 30A WiFi: Yes

Water on dock: Yes Restrooms Yes Showers: Yes

Alternative Mooring Options: Marina

Alternative Mooring Notes: Squalicum Harbor VHF 16 or phone (360) 676-2542 Visitor moorage is located on side-tie docks at Gates 3,9, and 12. No reservations accepted and is assigned first-come, first-served basis.



Corinthian Yacht Club of Bellingham

P.O. Box 101 Bellingham, WA 98227 USA Region: Northern Inland Waters WA USA



Club Information

Commodore

Laurent Martel

Laurenttelesfore@gmail.com

360-815-3980

Club Contact

Phone: Email:

WEB page: https://www.cycbellingham.org

Local Area

Laundry: Yes

Restaurants: Anthonys, The Loft, Giuseppes

Transportation:

Local Marine Services

Name: Phone:

Pump-Out: Yes Fuel: Yes

Haul-Out: Yes VHF Channel: 16 Chandlery: Yes

Other Information: Full-service Port. Redden Marine,

LFS both within walking distance.

Moorage

Moorage is with: Marina

GPS: 48° 45.411' N 122° 29.952' W

Location: East entrance Squalicum Hbr - Gate 9 - "O"

dock. West side

Dockage: 40' - See link below and Linked Page for

details.

Restricted Dates:

Boater's Contact: Office

Contact Phone: 360-676-2542

Time Limit: 24 hours Rafting: Not Allowed

Terms: CYC members' vacant berths only. See blue star map. If no slips available, use visitor dock. Register with Port of Bellingham, inform port that you are a CYC

member, port will bill us.

Facility Comments:

Power: 30A WiFi: Yes

Water on dock: Yes Restrooms Yes Showers: Yes

Alternative Mooring Options: Marina

Alternative Mooring Notes: CYC member's vacant berths only. See blue star map. If no slips available, use visitor dock. Register with Port of Bellingham, inform port

that you are a CYC member, port will bill us.



Flounder Bay Yacht Club

2400 Skyline Way Anacortes, WA 98221 USA Region: Northern Inland Waters WA USA





Club Information

Commodore

Terry Browne

dbrowneiii@gmail.com

360-588-6837

Club Contact

Phone: Go to www.fbyc.com and hit contact us. Webmaster will forward question to correct person.

Email: flounderbayyc@gmail.com WEB page: https://www.fbyc.com

Club House

Hours: Use of Club House w. prior arrangements w.

Dockmaster.

Comments: On D & E docks - Full galley, restroom,

dining area, WiFi, TV, & gas BBQs.

Local Area

Laundry: Yes

Restaurants: One block away.

Transportation: SKAT - transit bus two blocks away. Taxi service available to town. http://www.skagittransit.org/

Local Marine Services

Name: Phone:

Pump-Out: Yes Fuel: Yes Haul-Out: Yes VHF Channel: 16 Chandlery: Yes

Other Information: At the fuel dock

Moorage

Moorage is with: Marina

GPS: 48° 29.476' N 122° 40.843' W

Location: In Skyline Marina. Check-in courtesy dock near

the ramp to the clubhouse.

Dockage: Member vacant slips only - 44' max length

Restricted Dates: Boater's Contact:

Contact Phone: 360-293-5134

Time Limit: 5 days / calendar year

Rafting: Not Allowed

Terms: After check-in find vacant guest moorage slip


listed in laundry room.

Facility Comments:

Power: 30A WiFi: Yes

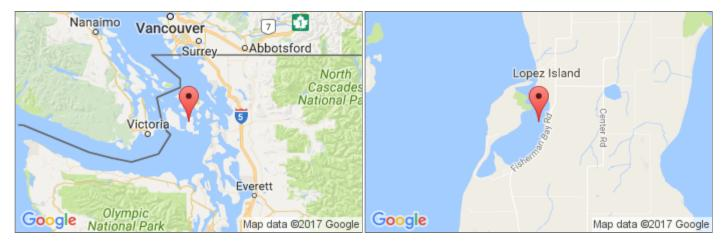
Water on dock: Yes Restrooms Yes Showers: Yes

Alternative Mooring Options: None



Lopez Island Yacht Club

P.O. Box 22 Lopez Island, WA 98261 USA Region: Northern Inland Waters WA USA



Club Information

Commodore

Paul Henriksen paulh@centurylink.net

and the tens

360-468-4822

Club Contact

Phone: 360-468-4581 Commodore Lang Langford Email: webwench@lopezislandyachtclub.com WEB page: https://lopezislandyachtclub.com

Local Area

Laundry: Yes Restaurants: Yes Transportation:

Local Marine Services

Name: Islands Marine Center

Phone: 360 468 3377 Pump-Out: Yes Fuel: Yes

VHF Channel: 72A Chandlery: Yes

Other Information: Islands Marine Center has haul-out &

marine service

Haul-Out: Yes

Moorage

Moorage is with: Resort

GPS: 48° 30.792' N 122° 54.951' W

Location: Slips assigned by Lopez Islander Resort &

Marina

Dockage: 1 or 2 boats **Restricted Dates:**

Boater's Contact: Resort Office / Owner Bill Diller Contact Phone: 800-736-3434 / 360-468-2233

Time Limit: 1 slip May 16 thru Sept.31, 2 slips Oct. 1 thru May 15, 1 visit per boat per month. No reciprocity slips Memorial Day weekend, over the week of the 4th of July or Labor Day weekend.

Rafting: Allowed

Terms: Register at Marina - Call in advance to see what slips available. No reciprocal slips during summer holidays. 30A and 50A connections available.

Facility Comments: Pool, jacuzzi, and new showers at

Resort

Power: 30A,50A WiFi: Yes

Water on dock: Yes

Restrooms Yes Showers: Yes

Alternative Mooring Options: None

Alternative Mooring Notes: Non reciprocal additional moorage available at Islander Resort and Islands Marine

Center.

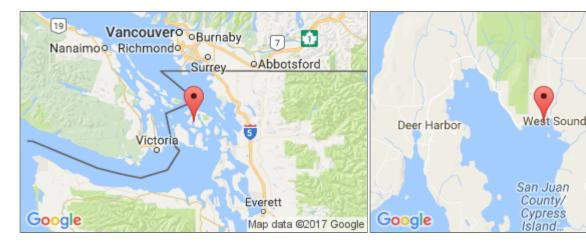


Orcas Island Yacht Club

P.O. Box 686 — 876 Deer Harbor Rd Eastsound, WA 98245 USA Region: Northern Inland Waters WA USA

Orcas Island

Map data @2017 Google



Club Information

Commodore

Dianne Jordan wilsgold@aol.com 360-376-6606

Club Contact

Phone: 360-376-5577 picnic shelter or Port Captain

Email: Use contact form on WEB page

WEB page: https://oiyc.org

Club House

Hours: Picnic shelter/clubhouse are open 24/7.

Comments: Picnic shelter with BBQ, sink/clean-up area & local phone. The water in bathroom is turned off in winter and the phone and WiFi are turned off until the end of April. The bathroom hallway will be under combination lock during the boating season and the combination will be in the kiosk.

Local Area

Laundry: No

Restaurants: The Kingfish Dining Room (aka West Sound Cafe) is near the OIYC dock (closed in winter). There are many other restaurants on the island.

Transportation: 360-376-7433 Shuttle & Rental Cars www.orcasislandshuttle.com 360-376-TAXI (8294) Orcas Island Taxi

Local Marine Services

Name: West Sound Marina Phone: 360-376-2314 Pump-Out: Yes

Fuel: Yes Haul-Out: Yes

VHF Channel: 16 monitored by West Sound Marina

Chandlery: Yes

Other Information: West Sound is a full service marina

adjacent to the OIYC reciprocal dock.

Moorage

Moorage is with: Yacht Club

GPS: 48° 37.858' N 122° 57.595' W

Location: West Sound, Orcas Island. All of the dock is reserved for reciprocal yacht club visitors except the East Side (Yellow Zone), which is reserved for OIYC members.

Dockage: 200' - unattended. Fill west side and east side outside the yellow zone. 2 boats tied side-to-side is allowed. 3 or more boats tied side-to-side is not permitted. Please stern-tie when dock is busy.

Restricted Dates: The entire dock is reserved for OIYC members for Opening Day (the first weekend in May) and for the round-the-County Race (the second weekend of November).

Boater's Contact: Mark Gasser

Contact Phone: 206-465-3490 (cell) 360-376-5577 (picnic shelter)

Time Limit: 2 days.
Rafting: Required

Terms: Dock in front of Picnic Shelter. No Reservations.

Tie up, then dock-box sign in. Fly your Burgee.

Facility Comments: Picnic Shelter with local-only phone, big kitchen sinks, and bathrooms w showers. 2017

Restroom Combination will be 5577.

Restroom Combination will be 5577

Power: None WiFi: Yes

Water on dock: No Restrooms Yes Showers: Yes

Alternative Mooring Options: Anchorage, Marina

Alternative Mooring Notes: West Sound Marina 360-376-2314 VHF16 info@westsoundmarina.com Anchor in 30-50ft w heavy anchor to break hardpan bottom. Mooring

balls are private.



Point Roberts Marina Resort

713 Simundson Drive Point Roberts, WA 98281 USA

Region: Northern Inland Waters WA USA





Club Information

Club Contact

Phone: 360-945-2255

Email: prmarina@pointrobertsmarina.com

WEB page: https://http://www.pointrobertsmarina.com

Local Area

Laundry: Yes

Restaurants: Pier Restaurant now open! 360-945-7437. Newly renovated, fully licensed, visit our website at

www.pointrobertsmarina.com for hours

Transportation: none-Bike rentals available from Pedal

Pushers Rental and sales nearby; visit

www.pedalpushers.webs.com to arrange delivery to the

Marina

Local Marine Services

Name: Phone:

Pump-Out: Yes

Fuel: Yes

Haul-Out: Yes

VHF Channel: 66a; monitored only during office hours.

Chandlery: Yes

Other Information: Free pump-out- on the fuel dock and

customs dock

Moorage

Moorage is with: Marina

GPS: 48° 58.436' N 123° 03.788' W

Location: slip to be assigned on arrival; check in at the

fuel dock.

Dockage: Maximum length 80 feet

Restricted Dates:

Boater's Contact: Taunya Massey Contact Phone: 360-945-2255

Time Limit: 2 nights per calendar year. Reservations required at least 48 hours in advance. Additional nights

\$1.25 per foot per night.

Rafting: Allowed

Terms: Reservations required minimum-48 hours ahead of time.Clear US customs (360-945-5211) - then register at the fuel dock. after hours call security at 360-945-2166. Request 30 or 50 amp power when reserving.

Facility Comments: Gated access to docks, showers. laundry. Snacks, licenses, bait/tackle, fuel dock, diesel, gas, propane, pump-outs, Pier Restaurant open; 7 days a week lunch & Dinner (Summer Hours)360-945-7437

Power: 30A,50A WiFi: Yes

Water on dock: Yes Restrooms Yes Showers: Yes

Alternative Mooring Options: Marina

Alternative Mooring Notes: vessels should be prepared as they may be assigned a slip with 50 amp 125/250 volt

power; adapters may not be available.



Point Roberts Yacht Club

P.O. Box 889 Point Roberts, WA 98281 USA Region: Northern Inland Waters WA USA





Club Information

Commodore

Drew Rickard drewj9@telus.net (604) 952-7744

Club Contact

Phone:

Email: See "Directors" page on web site

WEB page: https://www.pointrobertsyachtclub.com

Local Area

Laundry: Yes

Restaurants: Restaurant & pub (closed for fall/winter)

Transportation:

Local Marine Services

Name: Westwind Marine Services

Phone: (360) 945-5523

Pump-Out: Yes

Fuel: Yes

Haul-Out: Yes

VHF Channel: 66A

Chandlery: Yes

Other Information: Full-service boat yard. US customs (360-945-5211) dock on starboard as you enter marina.

Moorage

Moorage is with: Marina

GPS: 48° 58.398' N 123° 03.827' W

Location: Marina Office on 2nd floor. Tues - Sat. 9 am - 5 pm with extended hours during the boating season.

Dockage: 2 boats max. - Contact marina at least 48 hours ahead to make reservations prior to visit.

Restricted Dates:

Boater's Contact:

Contact Phone: 360-945-2255 & 360-945-2166 (after

hours)

Time Limit: 48 hours \$5/day - 2 days/year. Add'l nights \$1.25/ft./day. Privileged extended for two vessels at one time. Contact marina prior to arriving for reservation.

Rafting: Not Allowed

Terms: Upon arrival proceed to the fuel dock to check in, after first clearing customs (if necessary). Boats will receive packet at check-in w. maps, phone #, etc.

Facility Comments:

Power: 30A WiFi: Yes

Water on dock: Yes Restrooms Yes Showers: Yes

Alternative Mooring Options: None



Semiahmoo Yacht Club

9540 Semiahmoo Parkway #117 Blaine, WA 98230 USA Region: Northern Inland Waters WA USA



Club Information

Commodore

Lynette Morris-Reade

commodore@semiahmooyc.com

Club Contact

Phone:

Email: communications@semiahmooyc.com
WEB page: https://www.semiahmooyachtclub.com

Local Area

Laundry: Yes

Restaurants: Yes. Basic groceries at marina store. Beer & wine. Coffee and soup. Some boating supplies also available. Renowned Semiahmoo Resort with great dining

and amenities right beside the Marins

Transportation:

Local Marine Services

Name: Phone:

Pump-Out: Yes

Fuel: Yes Haul-Out: No

VHF Channel: 68 Chandlery: Yes

Other Information: Excellent prices on fuel at Semiahmoo Marina. High speed pump for large

purchases. Good place to fill up before going to Canada. Marine supplies and some groceries available in store.

Moorage

Moorage is with: Marina

GPS: 48° 59.41' N 122° 47.64' W

Location: Near Blaine. In Drayton Harbor, close to the Canadian border. Marina next to Semiahmoo Resort. For

a marina map go to

http://www.semiahmooyachtclub.com/Visitors.html.

Dockage: 60' at recip. slip on fuel dock, On the inside of the fuel dock, E of the fuel pumps in area marked. Member slips vary from 36' - 50'. Call 360-371-0440 See

http://www.semiahmoomarina.com/moorage/

Restricted Dates:

Boater's Contact:

Contact Phone: 360-371-0440

Time Limit: 2 nights/month at recip. slip on fuel dock. 2 nights/month in member slip if available. Must have 7 night gap between the two night uses. Present member

card. Fly Burgee.

Rafting: Not Allowed

Terms: Bow in, starboard tie. Water and electricity available. If arriving after 5:00pm or on Sunday call the Marina office (360) 371-0440 or on VHF 68 for information and gate and restroom code. Free showers. Free Wi-fi in the store and on the docks. See

http://www.comichmoomering.com/moorege/re

http://www.semiahmoomarina.com/moorage/reciprocal for additional info.

Facility Comments: Views of Mt. Baker. Will receive key to facilities with \$25 deposit. Groceries & sundries. Golf

courses, spa, & health club avail.

Power: 30A WiFi: Yes

Water on dock: Yes Restrooms Yes Showers: Yes

Alternative Mooring Options: Marina

Alternative Mooring Notes: Guest moorage available at 80¢/foot at Marina. Call Marina (360 371-0440 to check availability. Vacant SYC club member slips may be available. Free Wi-fi in the store and on the docks. Short dinghy ride to Blaine Marina and short walk to downtown Blaine shops and stores, including West Marine.

Anchorage in Drayton Harbor.



Port Ludlow Yacht Club

P.O. Box 65338 Port Ludlow, WA 98365-0338 USA Region: Olympic & Hood Canal WA USA





Club Information

Commodore

Anne Burrell-Smith comcur1@plyc.com

Club Contact

Phone:

Email: comcurr1@plyc.us
WEB page: https://www.plyc.us

Club House

Hours: check our website under Wreck Room for current

hours of operation

Comments: The Wreck Room is club's land-based facility. Contact the Wreck Room coordinator by email at:

wreckrm1@plyc.us

Local Area

Laundry: Yes

Restaurants: The Inn at Port Ludlow's Fireside Room

near for fine dining.

Transportation: we are on a bus route with service

several times a day

Local Marine Services

Name: Phone:

Pump-Out: Yes

Fuel: Yes Haul-Out: No

VHF Channel: 16 & 68

Chandlery: No

Other Information: free wifi @ marina, store has moderate variety of supplies, there are mobile marine repair services in the area and haul out 16 miles away in

Port Townsend.

Moorage

Moorage is with: Marina

GPS: 47° 55.30' N 122° 41.10' W

Location: inside east end of breakwater A

Dockage: 80' total length dock with 60' max boat length

Restricted Dates:

Boater's Contact: Marina Office **Contact Phone:** 360-437-0513

Time Limit: 48 hours/30 day period w. cumulative limit 5 days/year. Moorage is available first come first served

basis.

Rafting: Not Allowed

Terms: Check in at marina office - Inside of A Dock (first float) at East End of marina. No reservations. Both 30A

and 50A available for a charge.

Facility Comments: Store, video rental & book exchange. Use of BBQs require permission.

Power: 30A WiFi: Yes

Water on dock: Yes Restrooms Yes Showers: Yes

Alternative Mooring Options: None

Alternative Mooring Notes: Ludlow Bay is generally

considered to be a very good anchorage.



Port Townsend Yacht Club

P.O. Box 75 — 2503 Washington Street Port Townsend, WA 98368 USA

Region: Olympic & Hood . Canal WA USA



Club Information

Commodore

Duane Madinger

PTYCcommodore@gmail.com

(360) 385-5651

Club Contact

Phone: (206) 683-7378 Rear Commodore Email: PTYCcommodore@gmail.com WEB page: https://http://ptyc.net

Club House

Hours: As desired by users or renters of facility Comments: Available for rental for groups up to 135

people.

Local Area

Laundry: Yes

Restaurants: Many restaurants, coffee shops, & Safeway

supermarket near.

Transportation: Taxis & public transportation available to

downtown area.

Local Marine Services

Name: Port of Port Townsend Boat Haven (many

contractors

Phone: Call marina Pump-Out: Yes

Fuel: Yes Haul-Out: Yes

VHF Channel: 66A - 9 - 16

Chandlery: Yes

Other Information: Haul-out up to 300 tons. Numerous repair facilities on-site. Customs clearance is available by

appointment.

Moorage

Moorage is with: Marina

GPS: 48° 06.437' N 122° 46.273' W

Location: West of Port Townsend-Keystone ferry dock. Contact by VHF as approach. Enter between rock

breakwater & piling wave-break.

Dockage: 45' Slip. Second slip is seasonal June - Aug.

No reserva-tions accepted.. Restricted Dates: None

Boater's Contact: Harbormaster Tami Ruby Contact Phone: 360-385-2355 / 800-228-2803

Reimursement: None needed Time Limit: 1 night/month Rafting: Not Allowed

Terms: Office next to boat launch ramp at head of fuel dock. 12 o'clock check out. Boaters are responsible to pay

for their own electricity.

Facility Comments: Customs clearance by appointment.

Phones near docks.

Power: 30A WiFi: Yes

Water on dock: Yes Restrooms Yes Showers: Yes

Alternative Mooring Options: None

Alternative Mooring Notes: Point Hudson Marina (no

reciprocity)



Sequim Bay Yacht Club

P.O. Box 1261 Sequim. WA 98382 USA

Region: Olympic & Hood Canal WA USA





Club Information

Commodore

Ted Shanks

ual777boss@aol.com

Club Contact

Phone: 360-683-1338 (leave msg)

Email:

WEB page: https://www.sequimbayyachtclub.org

Club House

Hours: SBYC meets in main building of John Wayne

Marina second Wed monthly.

Comments: SBYC uses main building of John Wayne Marina for meetings. Happy hour (5 - 7)usually on 3rd Friday of each month in club room. Visitors welcome.

Local Area

Laundry: Yes

Restaurants: Dockside Grill open for lunch & dinner (360-683-7510). Sequim has retaurants, groceries, liquor, etc.

Transportation: Bus or taxi to town of Sequim approx. 3

miles from marina.

Local Marine Services

Name: West Bay Boat approx 1.2 miles on W Sequim

Bay Rd

Phone: 360-683-4066 Pump-Out: Yes Fuel: Yes

Haul-Out: No

VHF Channel: Not monitored.

Chandlery: No Other Information:

Moorage

Moorage is with: Marina

GPS: 48° 03.881' N 123° 02.417' W

Location: West of Protection Island - 2 rigid navigation aids(one entrance light #2 and one entrance daybeacon #4, both with red triangular dayboards) mark the entrance to channel into Sequim Bay. Do not cut between these markers. In December 2015 the coast guard replaced the floating buoys with the rigid more visible

daybeacons/dayboards. See 'Linked Page'.

Dockage: Vacated member slips. First come first serve. Please check in with Harbormaster for available slips. An after hours listing of any available SBYC vacated member slips is posted.

Restricted Dates: none

Boater's Contact: Harbormaster / Ron Amudson Contact Phone: 360-460-7623 / 360-417-3440

Time Limit: 1 day/month Rafting: Not Allowed

Terms: After hours sign-up sheets and emergency numbers are available outside harbormaster's office.Dock access is secured 5pm to 8am. An access card is available from harbormaster's office (8am to 5pm) or call (360)460-7623.

Facility Comments: Restrooms open 8 am - 10 pm. Bosun's Locker (1st floor marina bldg) has small store w ice. Brochure avail from harbormaster.

Power: 30A WiFi: Yes

Water on dock: Yes **Restrooms** Yes Showers: Yes

Alternative Mooring Options: None

Alternative Mooring Notes: Anchorage available south of Pitship Pt. Mooring Buoys are available at Sequim Bay State Park, south of marina. Shallow draft boats can use State Park dock. State Park fees apply for buoys and dock use.



Camano Island Yacht Club

P.O. Box 1041 - Stanwood, WA 98292 — 129 North Sunset Drive Camano Island , WA 98282 USA

Region: Whidbey & Everett WA USA





Club Information

Commodore

Jean Teague

bjteague1@netzero.com

425 501-4050

Club Contact

Phone: 360-387-3737 msg phone with who to contact

Email: info@camanoislandyachtclub.net **WEB page:** https://camanoislandyachtclub.net

Club House

Hours: Brunch 2nd Sun. each mo. till noon / Dinner Next Saturday after Brunch Social hour start 5:30 pm Dinner at

7 pm. - Call for reservations.

Comments: Beachside BBQ & picnic area / Clubhouse

avail. to rent.

Local Area

Laundry: No Restaurants: No

Transportation: Island County Transit.

Local Marine Services

Name: Phone:

Pump-Out: No Fuel: No Haul-Out: No

VHF Channel: None Chandlery: No Other Information:

Moorage

Moorage is with: Yacht Club

GPS: 48° 12.991' N 122° 32.337' W

Location: Saratoga Passage on NW side Camano Island

(East of Penn Cove

Dockage: Dock for day use only. 2 mooring buoys 30'

max. buoys

Restricted Dates:

Boater's Contact: Frank Waterworth

Contact Phone: 425-231-8654

Time Limit: No over night on the dock

Rafting: Not Allowed

Terms: Call Frank Waterworth for information 425-231-

8654

Facility Comments:

Power: None WiFi: No

Water on dock: No Restrooms Yes Showers: No

Alternative Mooring Options: Mooring Balls **Alternative Mooring Notes:** Mooring Balls are for

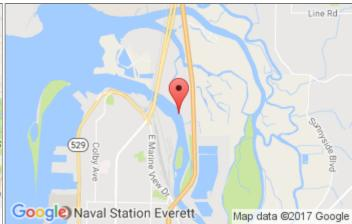
Reciprocal Club members.



Dagmars Yacht Club

P.O. Box 1161 Everett, WA 98201 USA Region: Whidbey & Everett WA USA





Club Information

Commodore

Kathy Watne

commodore@dagmars.us

+1 425 742 0868

Club Contact

Phone: +1 425 337 6239

Email: commodore@dagmars.us
WEB page: https://www.dagmars.us

Local Area

Laundry: Yes Restaurants: None Transportation: None

Local Marine Services

Name: Phone:

Pump-Out: Yes

Fuel: No

Haul-Out: Yes VHF Channel: 13 Chandlery: No

Other Information: Marine technician service avail. /

Haul out to 38'

Moorage

Moorage is with: Marina

GPS: 48° 00.753' N 122° 10.775' W

Location: 2.5 miles up Snohomish R. - East at Preston Pt. - 1 mile past RR bridge 37 (VHF 13 to open) on North

shore

Dockage: 150' dock (side tie) Max. 3 - 5 boats

Restricted Dates:

Boater's Contact: Marina Office **Contact Phone:** +1 425 745 2275

Time Limit: 2 nights max **Rafting:** Not Allowed

Terms: Max draft 4' @ low tide. Check in at marina office. Facility Comments: Mt. Ranier view. Ice, Covered BBQ

pit, childrens' play area

Power: 30A WiFi: No

Water on dock: Yes Restrooms Yes Showers: No

Alternative Mooring Options: None

E/R

Emerald Rose Yacht Club

P.O. Box 18432 Seattle, WA 98118 USA Region: Whidbey & Everett WA USA





Club Information

Commodore

Robert Burns

rburns1183@aol.com

425-255-1981

Club Contact

Phone: 425-255-1981

Email:

WEB page: https://www.easysite.com/emeraldroseyc

Local Area

Laundry: No

Restaurants: Oak Harbor - 10 miles south **Transportation:** Island Transit - 360.678.7771

Local Marine Services

Name: Phone:

Pump-Out: Yes

Fuel: Yes Haul-Out: No

VHF Channel: 16 / 68

Chandlery: No

Other Information: Porta Potty dump on dock

Moorage

Moorage is with: Marina

GPS: 48° 23.892' N 122° 37.706' W

Location: Cornet Bay off the SE side of Deception Pass. **Dockage:** 2 boats per night per YC w. 45' maximum

length

Restricted Dates:

Boater's Contact: Marina / Robert Burns Contact Phone: 360-425-7610 / 425-255-1981

Time Limit: 2 nights per year per boat - First come first

served.

Rafting: Not Allowed

Terms: Use caution entering/leaving marina and follow the marked dredged channel into/out of the marina. **Facility Comments:** Provisioning supplies avail.

Power: 30A WiFi: No

Water on dock: Yes Restrooms Yes Showers: No

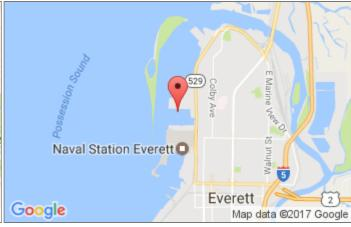
Alternative Mooring Options: None



Everett Yacht Club

404 - 14th Street Everett, WA 98201 USA Region: Whidbey & Everett WA USA





Club Information

Commodore

Steve Simester

Club Contact

Phone: ?? Email:

WEB page: https://www.everettyachtclub.com

Club House

Hours: Wed. 6 pm bar opens w. surprise dinner, potluck,

or BBQ.

Comments: Clubhouse available for rental. 425-259-0830

Katrina (facilities)

Local Area

Laundry: Yes Restaurants: Yes Transportation: Yes

Local Marine Services

Name: Harbor Marine Phone: 425-259-3285

Pump-Out: Yes Fuel: Yes Haul-Out: Yes VHF Channel: 16 Chandlery: Yes

Other Information:

Moorage

Moorage is with: Yacht Club

GPS: 47° 59.90' N 122° 13.20' W

Location: South side dock near fuel dock just N after

enter.

Dockage: 100' total. 50' max length.

Restricted Dates: Not available during Lighted Boat

Parade & Slough Cruise.

Boater's Contact: Dockmaster / Marina Office **Contact Phone:** 206-409-6583 / 425-259-6001

Time Limit: 48 hours. Not available during Lighted Boat

Parade & Slough Cruise.

Rafting: Allowed

Terms: Drop box at head of ramp.

Facility Comments: Phones + Recycling. Restrooms require code after 10 pm. avail from Dockmaster.

Power: 30A

WiFi:

Water on dock: Yes Restrooms Yes Showers: Yes

Alternative Mooring Options: Marina



Mukilteo Yacht Club

P.O. Box 915 Mukilteo, WA 98275 USA Region: Whidbey & Everett WA USA





Club Information

Commodore

Barbara Lamb

commodore@mukilteoyachtclub.com

425-879-8707

Club Contact

Phone: 907-444-8490 - Matt Thompson - Vice

Commodore

Email: myc@mukilteoyachtclub.com

WEB page: https://www.mukilteoyachtclub.com

Club House
Hours:
Comments:

Local Area

Laundry: Yes

Restaurants: Many within walking distance. Bus to casino

Transportation: Community Transit

Local Marine Services

Name: Phone:

Pump-Out: Yes

Fuel: Yes Haul-Out: Yes VHF Channel: 16 Chandlerv: Yes

Other Information: Marine supplies & maintenance facilities readily available - West Marine, Harbor Marine,

etc.

Moorage

Moorage is with: Marina

GPS: 47° 59.855' N 122° 13.399' W

Location: On north guest dock 6, slips 1 thru 32 (40ft. &

50ft. slips).

Dockage: First come first serve on space available.

Restricted Dates:

Boater's Contact: Dockmaster **Contact Phone:** 425-259-6001

Time Limit: 1. Up to one (1) night of moorage paid by MYC per vessel per month. 2. Up to one (1) slip per night on a first come first serve basis if space is available. 3. Up

to three (3) nights per calendar

Rafting: Not Allowed

Terms: Check in with Dockmaster on arrival for moorage

assignment.

Facility Comments: Cable TV available at some slips. Wi-

Fi

Power: 30A WiFi: Yes

Water on dock: Yes Restrooms Yes Showers: Yes

Alternative Mooring Options: Marina

Alternative Mooring Notes: Other yacht clubs also have

reciprocal available at Port of Everett.

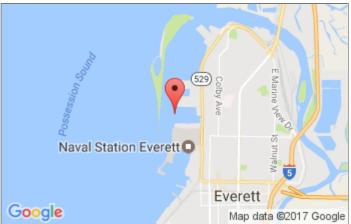


Navy Yacht Club - Everett

P.O. Box 12217 — Meets in Everett at Knights of Columbus Hall Everett, WA 98206-2217 USA

Region: Whidbey & Everett WA USA





Club Information

Commodore

Rich Plumb

richplumb@q.com (253) 639-3123

Club Contact
Phone: N/A

Email: dalemoses@aol.com

WEB page: https://www.nyceinfo.org

Local Area

Laundry: Yes

Restaurants: Multiple restaurants within walking distance

of marina.

Transportation: Everett Transit bus stops at Marina on

West Marine View Drive.

Local Marine Services

Name: Port of Everett Phone: 425-259-6001 Pump-Out: Yes

Fuel: Yes Haul-Out: Yes VHF Channel: 68 Chandlery: Yes

Other Information: Marine supplies and maintenance

facilities readily available.

Moorage

Moorage is with: Marina

GPS: 47 ° 59.85 N 122 ° 13.4 W

Location: North Marina (12th St.), Dock 6, slips 1-32 - to

starboard as you enter new marina.

Dockage: Two slips (i.e. two boats/night)

Restricted Dates: None

Boater's Contact: Marina Office Contact Phone: 425-259-6001 Reimursement: Not applicable

Time Limit: One night per month, first come - first served

Rafting: Not Allowed

Terms: Be watchful for river current. Can use any slip not

used/reserved. 53' max. length.

Facility Comments: Electricity is free for reciprocal

guests!

Power: 30A,50A

WiFi: Yes

Water on dock: Yes Restrooms Yes Showers: Yes

Alternative Mooring Options: None

Alternative Mooring Notes: Two other yacht clubs also have reciprocals at Everett Marina (Mukilteo YC & Milltown Sailling Association). Everett YC has its own

reciprocal dock north of the Marina gas dock.



Oak Harbor Yacht Club

P.O. Box 121 — 1301 SE Catalina Drive Oak Harbor, WA 98277 USA

Region: Whidbey & Everett WA USA





Club Information

Commodore

Avis Berney

theyachtclub@comcast.net

Club Contact

Phone: 360-675-1314

Email: theyachtclub@comcast.net WEB page: https://www.ohyc.org

Club House

Hours: Bar & Lounge - Open Wed. - Sat. evenings. Hours

posted on Club House.

Comments: Bar & Lounge. You are welcome to attend Friday night's BBQ which is a potluck. Wednesday steak/chicken/salmon barbeque is reservations before

noon, must confirm with manager.

Local Area

Laundry: Yes

Restaurants: No; closest grocery 1 mile, downtown area about 1/2 mile; free transit on Island Transit bus, call for service to marina.

Transportation: Island County Transit (free bus service to and from marina), taxis.

Local Marine Services

Name: Oak Harbor Marina Phone: (360) 279-4575

Pump-Out: Yes

Fuel: Yes Haul-Out: Yes VHF Channel: 16 Chandlery: No

Other Information: Very Friendly Marina and YC

Moorage

Moorage is with: Marina

GPS: 48° 17.201' N 122° 38.020' W

Location: When approaching Oak Harbor, NW of #2 red buoy, there are several rocks that are covered at high tide. Don't cut the buoy short. Stay in the channel.

Dockage: 40' max length - 2 slips as assigned by marina. May 1 to Sep 15 side tie G2 on north side of marina near

main walkway. 40' max length.

Restricted Dates: Third week of July for Race Week.

Boater's Contact: Harbor Master Chris Sublet

Contact Phone: 360-279-4575

Reimursement: Send to OHYC, 1301 SE Catalina Ave,

Oak Harbor, WA 98277

Time Limit: 2 days/month. Reciprocal not avail 3rd week

in July (Race Week). Does not include electricity.

Rafting: Not Allowed

Terms: Off season two 40' slips as assigned by marina. Register with harbormaster, send receipt to OHYC for reembursement. May 1 to Sep 15 - side tie G2 near Main Walkway. Register with harbormaster, pay for electricity only. Dredged fairway is south of white channel markers.

Facility Comments: Gate Key. Free mobile pump-out on Thursdays.

Power: 30A WiFi: Yes

Water on dock: Yes Restrooms Yes Showers: Yes

Alternative Mooring Options: Anchorage

Alternative Mooring Notes: Free mobile pump-out on

Thursdays.



Swinomish Yacht Club

P.O. Box 602 — 310 North 1st Street LaConner, WA 98257 USA Region: Whidbey & Everett WA USA





Club Information

Commodore

Bob Davisson

commodore@swinomishyachtclub.org

Club Contact

Phone: 360-466-4902

Email: info@swinomishyachtclub.org

WEB page:

https://http://www.swinomishyachtclub.org/?page_id=319

Club House

Hours: Special Swinomish Yacht Club Events or Private

Party Event Rental Only. No daily hours.

Comments: Located in the picturesque town of LaConner, Washington, the clubhouse is an excellent venue for weddings/receptions, business luncheons, reunions, meetings, or any other gathering that requires a

lar

Local Area

Laundry: Yes

Restaurants: Many restaurants, shops, galleries,

boutiques, & museums in La Conner.

Transportation: LaConner within walking distance.

Local Marine Services

Name: Phone:

Pump-Out: Yes

Fuel: Yes

Haul-Out: Yes VHF Channel: 66A Chandlery: Yes

Other Information: Numerous boating services available.

Moorage

Moorage is with: Marina

GPS: 48° 23.714' N 122° 29.790' W

Location: Reciprocal dock is inside La Conner Marina's South Basin visitors' dock - West side of dock. Enter

marina just S of fuel dock & turn S.

Dockage: 110' of dock - no restriction on boat length. Use

caution and be courteous if you are over 50' please.

Restricted Dates:

Boater's Contact: Dock Master Brent Malone on "Fish

Tales'

Contact Phone: 360-466-7418 / 360-466-3118

Reimursement: none

Time Limit: 1st night is \$5. Pay 2nd night at port rate, see our info sheet at the dock. Approx \$.50 per foot. (subject

to update and season) First come, first served.

Rafting: Not Allowed

Terms: **Swift Current at Dock** /Register at head dock inside gate. You must fly your yacht clubs burgee, and you must have a valid reciprocal yacht club membership

Facility Comments: Garbage & recycling on site. WiFi Internet is provide by the La Conner marina at no charge.

Power: 30A WiFi: Yes

Water on dock: Yes Restrooms Yes Showers: Yes

Alternative Mooring Options: Marina

Alternative Mooring Notes: Paid guest moorage is also

available at marina if reciprocal moorage is full.

Reciprocal clubs are at a reduced rate. You must notify

the Port when paying.



Bremerton Yacht Club

2700 Yacht Haven Way NW Bremerton. WA 98312 USA

Region: Puget Sound North WA USA





Club Information

Commodore

Dan Saikkonen sailboat46@gmail.com

360-633-0778

Club Contact

Phone: 360-479-2662

Email: bremertonyc@comcast.net

WEB page: https://www.bremertonyachtclub.org

Club House

Hours: Tues to Thursday 9:00 to 5:00. Friday 9:00 to 7:00. Saturday 9:00 tp 3:00 Subject to change

Comments: and use of the lounge area. Store w snacks

(open during normal club hours).

Local Area

Laundry: No

Restaurants: Small clubhouse store.

Transportation:

Local Marine Services

Name: Phone:

Pump-Out: Yes

Fuel: No Haul-Out: No VHF Channel: Chandlery: Yes

Other Information: Some marine supplies at their store.

Moorage

Moorage is with: Yacht Club

GPS: 47° 35.29' N 122° 39.75' W

Location: Bremerton Phinney Bay - South side of Port Washington Narrows which connects Sinclair Inlet

(Bremerton) to Dyes Inlet (Silverdale).

Dockage: 250 feet on the east edges of main N/S dock and can accommodate yachts up to 60 ft in length.

Restricted Dates:

Boater's Contact: Caretakers in Club House

Contact Phone: 360-479-2662

Time Limit: 2 weeks of moorage per calander years, with the first 3 days of free moorage, \$5/day after first 3 days.

There is a \$3/day per power cord.

Rafting: Allowed

Terms: Guest dock between 3 strings of covered moorage against East side of N-S dock. Register is in the

shack at end of pier

Facility Comments: A key card is needed for the docks and facilities. It can be gotten at the pier shack. Free bag of ice, There is a store in club house, There is a small

park adjacent to the yacht club with a shelter

Power: 30A WiFi: Yes

Water on dock: Yes Restrooms Yes Showers: Yes

Alternative Mooring Options: Anchorage

Alternative Mooring Notes: Anchorage in Phinney Bay



Brownsville Yacht Club

9790 Ogle Road NE, Box 16 Bremerton, WA 98311 USA Region: Puget Sound North WA USA



Club Information

Commodore

Carolyn Thomas

commodore@brownsvilleyachtclub.org

Club Contact

Phone: (360) 447-8715

Email: info@brownsvilleyachtclub.org

WEB page: https://brownsvilleyachtclub.org

Club House

Hours: Sun thru Thur 8am to 12pm, Fri and Sat 8am to

2am by rental only

Comments: Rentals available in advance for groups up

to 71 people.

Local Area

Laundry: Yes

Restaurants: Host Boat Concierge Services (Hosts - 360 674 6663) Brownsville Marina a Public Port with Boat launch, park, pavilion, propane, 8am to 5pm phone 360 692 5498 Brownsville Marina Fuel Dock open 830am to 430pm. Brownsville Deli & Diner 8am to 8pm closed mondays. (Phone 360 692 4127) Free WIFI Ask host boat or marina office for password Daily Stop (Brownsville Store), 630am to 8pm weekdays, 8am to 8pm weekends. Phone 360 692 2073 Sweeney's Country Style Meats and Seafood,9am to 5pm weekdays, 10am to 3pm Saturdays. Phone 360 692 8802 Rustic Pea Pod Antiques (about 1/2 mile walk or drive)

Transportation: Taxi

Local Marine Services

Name: Brownsville Marina (Port of Brownsville)

Phone: 360 692 5498 **Pump-Out:** Yes

Fuel: Yes Haul-Out: No

VHF Channel: 16 & 66A

Chandlery: No

Other Information: Fuel at end of "A" dock. Pump-out at enterance to marina on south end of Breakwater & on

main dock.

Moorage

Moorage is with: Marina

GPS: 47° 39.10' N 122° 36.65' W

Location: Burke Bay - on Port Orchard Passage

between Bremerton + Keyport.

Dockage: 90' breakwater moorage space. Max 2 boats/day. Also BVYC member slips when vacant and

available, limits as noted apply.

Restricted Dates:

Boater's Contact: Port Office **Contact Phone:** 360-692-5498

Time Limit: 2 days/mo. 4 days/year - but free reciprocal only available until BVYC has reached its monthly payment limit to Port of Brownsville, or if vacant member

slip is available.

Rafting: Not Allowed

Terms: Reciprocal forms at port office. Visitor

responsible for electrical fees.

Facility Comments: Garbage & recycle onsite. Propane

available. Diesel and Gas onsite.

Power: 30A

WiFi:

Water on dock: Yes Restrooms Yes Showers: Yes

Alternative Mooring Options: Anchorage, Marina
Alternative Mooring Notes: Anchor to SE of Marina in

Grahn's Cove. Careful of a N wind.



Corinthian Yacht Club of Edmonds

CYCE P.O. Box 481 Edmonds, WA 98020 USA Region: Puget Sound North WA USA





Club Information

Commodore
Alan Blodgett
Club Contact

Phone: 206-542-5727

Email: cycedmonds@gmail.com
WEB page: https://cycedmonds.org

Local Area

Laundry: Yes Restaurants: Yes

Transportation: Shuttle Van service.

Local Marine Services

Name: Phone:

Pump-Out: Yes Fuel: Yes Haul-Out: Yes VHF Channel: 69 Chandlery: Yes

Other Information: No retail chandlery nearby. Port has van service. Small inventory of marine parts at Edmonds Auto. Stainless steel fasteners at Edmonds hardware.

Moorage

Moorage is with: Marina

GPS: 47° 48.560' N 122° 23.495' W

Location: Use Guest Dock at Port of Edmonds

Dockage: 2 boats per night.

Restricted Dates:

Boater's Contact: Dockmaster Contact Phone: 425-775-4588 Time Limit: 1 night, 2 times/year.

Rafting: Allowed

Terms: First come first serve. Mail rebate system.\$40 maximum per stay. Not available the first weekend of October/ Foulweather Bluff Race. For reimbursement send copy of receipt and current membership card to CYCE / POB 481 / Edmonds, WA 98020

Facility Comments: Laundry nearby. No chandlery or

hardware store within walking distance.

Power: 30A WiFi: Yes

Water on dock: Yes Restrooms Yes Showers: Yes

Alternative Mooring Options: None



Kingston Cove Yacht Club

P.O. Box 81 — 25864 Washington Blvd. Kingston, WA 98346-081 USA Region: Puget Sound North WA USA



Map data ©2017 Google

Club Information

<u>Commodore</u>

Tony Clark

Club Contact

Phone: 360-297-3371 Email: info@kcyc.org

WEB page: https://http://kcyc.org

Club House

Hours: Friday 6 - 9 pm. Happy Hour

Comments: Avail. for rent. Questions 360-297-3371 or remtal manager Katherine Klint at West Sound Services

360-297-5290.

Local Area

Laundry: Yes Restaurants: Yes

Transportation: Electric Car available for guests at Port

of Kingston.

Local Marine Services

Name: Port of Kingston Phone: 360-297-3545 Pump-Out: Yes

Fuel: Yes Haul-Out: No VHF Channel: 65 Chandlery: No

Other Information: Electric Car available for checkout

Moorage

Moorage is with: Marina

GPS: 47° 47.50' N 122° 29.70' W

Location: The reciprocal slips (G-5 & G-6) at the foot of the guest dock are available to members of bona fide yacht clubs that have an established reciprocal relation with the Kingston Cove Yacht Club from May 1 to September 30. (One slip may be sublet for winter

moorage from October 1 to April 30

Dockage: (2) 50' Slips for 2 - 4 boats. First come, first

serve.

Restricted Dates: October 1st to April 30th

Boater's Contact: Harbormaster / Nancy Payne

Contact Phone: (360) 297-3545

Time Limit: first night \$4.00; Subsequent nights \$4.00

Plus \$.30/ft for up to 3 consecutive nights.

Rafting: Not Allowed

Terms: Register at Port Office after docking. Will receive

combination to restroom & laundry facilities.

Facility Comments:

Power: 30A WiFi: Yes

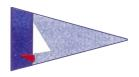
Water on dock: Yes Restrooms Yes Showers: Yes

Alternative Mooring Options: Mooring

Balls, Anchorage, Marina

Alternative Mooring Notes: Mooring balls available North of ferry dock Anchorage available in Appletree

Cove. Guest docks at Port of Kingston.



Port Madison Yacht Club

P.O. Box 10002 Bainbridge Island , WA 98110 USA Region: Puget Sound North WA USA





Club Information

Commodore

Jim Laws

Club Contact

Phone: 206-842-8826 phone available in clubhouse for

local use

Email: info@portmadisonyc.org

WEB page: https://portmadisonyc.org

Club House

Hours:

Comments: Kitchen & deck with BBQ

Local Area

Laundry: No

Restaurants: No restaurants or stores near.

Transportation: Local bus service during commuter

hours - Kitsap transit.

Local Marine Services

Name: Phone:

Pump-Out: No

Fuel: No Haul-Out: No

VHF Channel: None monitored

Chandlery: No
Other Information:

Moorage

Moorage is with: Yacht Club

GPS: 47° 42.034' N 122° 31.744' W

Location: Port Madison on N end of Bainbridge Island Halfway into the bay west of Seattle YC outstation. Watch

depth at low tide.

Dockage: 100' guest dock. 110 volt power for use only

while boat occupied.

Restricted Dates:

Boater's Contact: Langley Gace

Contact Phone: 206-947-1483 - Club yearbook in

registration box

Time Limit: 2 consecutive days. No reservations. Tie up

and sign guest book.

Rafting: Allowed

Terms: To approach guest dock pass around the west end of their docks to the long dock on the inside of the

finger piers.

Facility Comments: 110 Volt power not for overnight

usage - used for hand tools only.

Power: 15A WiFi: No

Water on dock: Yes Restrooms Yes Showers: No

Alternative Mooring Options: Anchorage



Port Orchard Yacht Club

P.O. Box 3 Port Orchard, WA 98336-0003 USA Region: Puget Sound North WA USA





Club Information

Commodore

Gregory Perkins (253) 235-1957

Club Contact

Phone: 360-876-9010

Email: secretary@poyc.org

WEB page: https://www.poyc.org

Club House Hours:

Comments: Free use of clubhouse and Sweany's Place by pre-arrangement. Covered BBQ area. Feel free to join

in during any club activities.

Local Area

Laundry: Yes

Restaurants: Port Orchard restaurants (casual & fine dining), bakery, microbrewery pubs, & shops approximately 10 minute walk. Local ferry service available from Port Orchard to Bremerton waterfront area and shops

Transportation:

Local Marine Services

Name: Phone:

Pump-Out: Yes Fuel: Yes

Haul-Out: Yes

VHF Channel: Not monitored

Chandlery: Yes

Other Information: POYC is flanked by 2 full-service

marine repair facilities.

Moorage

Moorage is with: Yacht Club

GPS: 47° 32' 25" N 122° 38' 45" W

Location: Sinclair Inlet - South side - across from

Bremerton Navy Base.

Dockage: 3 slips; ""M-24"(SE corner, Adjacent to D Dock, 60 feet,less than 5'at MLLW,);"E1"(SW corner, adjacent to common cover, 10'X32'); "M15"(enter from N, adjacent

to brow, 20'X60', less than 5'at MLLW).

Restricted Dates:

Boater's Contact: POYC members listed in the M-Dock

registration kiosk area

Contact Phone: 360-876-9010

Time Limit: First 3 days/stay is free. \$5/day additional days with officer approval - up to 14 days/year. 30 Amp Power -\$3/day Reservations are required for special event group cruise-ins.

Rafting: Not Allowed

Terms: The registration/Gate Card Box is located on M dock just north of the main brow. Contact any of persons

listed for assistance or gate key.

Facility Comments: Phone, ice & garbage.

Power: 30A

WiFi:

Water on dock: Yes Restrooms Yes Showers: Yes

Alternative Mooring Options: None



Poulsbo Yacht Club

18129 Fjord Drive NE - Suite T Poulsbo, WA 98370 USA Region: Puget Sound North WA USA





Club Information

Commodore

Lisa Conrad

Commodore@poulsboyc.org

Club Contact

Phone: 360-779-3116 (Mon & Wed only)

Email: poulsboyc@gmail.com
WEB page: https://poulsboyc.org

Club House
Hours:
Comments:

Local Area

Laundry: Yes

Restaurants: In downtown Poulsbo - about 4 blocks from

clubhouse.

Transportation:

Local Marine Services

Name: Phone:

Pump-Out: Yes

Fuel: Yes Haul-Out: No VHF Channel: Chandlery: No

Other Information: Fuel at Port of Poulsbo (1/3 mile N of

YC marina) - 360-779-3505.

Moorage

Moorage is with: Yacht Club GPS: 47° 43.6 N 122° 38.3 W

Location: Second marina on Starboard side as you enter

Liberty Bay.

Dockage: 225' Inside of breakwater.

Restricted Dates:

Boater's Contact: Linda Loux, Dennis Prasch

(Dockmasters)

Contact Phone: 206-713-1609, 360-689-3566

Time Limit: One 24 hour stay/quarter for \$5 fee. The second through fourth nights are \$.50/foot. Recip fee includes one 30 amp hookup. No reservations. First come

first served.

Rafting: Not Allowed

Terms: Kiosk on "C" Dock. Additional electrical connection are an additional \$5 per day. If a boat pulls in and needs the use of one of the 2 receptacles, the first boat must relinquish one of the 2 receptacles.

Facility Comments: Washroom & showers in reciprocal areas of clubhouse. Ice (\$1/bag), dock carts. Entrance cards available. Garbage & recycling north end parking lot.

Power: 30A WiFi: No

Water on dock: Yes Restrooms Yes Showers: Yes

Alternative Mooring Options: None



Roche Harbor Yacht Club

P.O. Box 94426 Seattle, WA 98124 USA Region: Puget Sound North WA USA



Club Information

Commodore

Lynn Sipkens commodore@rhyc.org 206-436-9217

Club Contact

Phone: 253-225-0215 (Thomas Miner)
Email: rearcommodore@rhyc.org
WEB page: https://www.rhyc.org

Local Area

Laundry: Yes

Restaurants: Short walk to restaurants, many other shops & 24-hr. banking. Waterfront Park has festivals,

events, music. Naval museum near.

Transportation: Buses near. Next to ferry terminal to

Seattle & Port Orchard.

Local Marine Services

Name: Phone:

Pump-Out: Yes

Fuel: Yes Haul-Out: No VHF Channel: 66A Chandlery: No Other Information:

Moorage

Moorage is with: Marina

GPS: 47° 33.688' N 122° 37.348' W

Location: Check in at the Port of Bremerton

Harbormaster's office & request RHYC recripr. moorage. **Dockage:** 80 ft of dock space for up to 2 boats max. per

night paid by RHYC. Marina accepts boats over 80 ft, owner/user responsible for extra costs.

Restricted Dates:

Boater's Contact: Harbormaster

Contact Phone: 360-373-1035 / 1-800-547-3661 (after

hours)

Time Limit: Moorage first come first serve basis, no reservations accepted. Each boat max. stay is 2 night's per month. Maximum of 2 boats per night with combined

max. moorage paid of 80 ft.

Rafting: Not Allowed

Terms: Harbormaster will collect for power & extras.

Facility Comments: Restrooms etc next to harbormaster's office. Wi Fi available

Power: 50A WiFi: Yes

Water on dock: Yes Restrooms Yes Showers: Yes

Alternative Mooring Options: Marina



Seabacs Yacht Club (Boeing Co.)

P/O Box 3707, M/S 4H-58 Seattle. WA 98124 USA Region: Puget Sound North WA USA





Club Information

Commodore

Patrick Forbes

patbbbb@comcast.net

(360) 668-3190

Club Contact

Phone: Any Club Officer - Recipr. Chair Craig Waffle 352

631-3020

Email: majwaffle@yahoo.com

WEB page: https://http://www.seabacs.com

Local Area

Laundry: Yes

Restaurants: Cafe/Deli in port office building. No others

within walking distance.

Transportation:

Local Marine Services

Name: Phone:

Pump-Out: Yes

Fuel: Yes Haul-Out: No VHF Channel: Chandlery: No

Other Information: Full service marina.

Moorage

Moorage is with: Marina

GPS: 47° 39.10' N 122° 36.80' W

Location: On Kitsap Peninsula about 4 miles South of the

Agate Pass bridge & 7 milels North of Bremerton.

Dockage: Several 100' of side tie & some 40' slips on

marina breakwater.

Restricted Dates:

Boater's Contact:

Contact Phone: 360-692-5498

Time Limit: 2 nights - 1 time/month. Visitor pays for

electricity if used.

Rafting:

Terms: On guest dock. Max 2 boats/night. Max 40' boat

length.

Facility Comments: Restrooms on guest docks. Add'l restrooms & showers at main marina building. Picnic area

& Pavillion available.

Power: 30A

WiFi:

Water on dock: Yes Restrooms Yes Showers: Yes

Alternative Mooring Options: None



Sinclair Inlet Yacht Club

P.O. Box 1197 Port Orchard, WA 98366 USA Region: Puget Sound North WA USA



Club Information

Commodore

Rhonda Jungquist siycrecip@gmail.com 360-769-2213

Club Contact

Phone: 360-769-2213 Rhonda Jungquist, Commodore Email: siycrecip@gmail.com Rhonda Jungquist WEB page: https://sinclairinletyachtclub.com

Local Area

Laundry: Yes

Restaurants: Several restaurants, shops, groceries, movies, library, US Post Office and and other businesses are located adjacent to marina in downtown Port Orchard.

Transportation: Public bus service at dock side along with, foot ferry service to Bremerton/Washington State

Ferry (to/from Seattle) and taxi service.

Local Marine Services

Name: Phone:

Pump-Out: Yes

Fuel: Yes Haul-Out: Yes

VHF Channel: VHF 66A

Chandlery: Yes

Other Information: Full service repair yards located close

by

Moorage

Moorage is with: Marina

GPS: 47° 32.69 N 122° 38.37 W **Location:** Port Orchard Marina **Dockage:** See Moorage Details below:

Restricted Dates:

Boater's Contact: Marine Office

Contact Phone: 360-876-5535 / 1-800-547-3661 After hours, non-emergency answering service: -800-547-3661

Time Limit: 24 consecutive hours, once in a 60-day period. Up to 3 boats from the same yacht club will be granted reciprocal moorage in any 24 consecutive hours. (See Added information in Alternative Mooring Notes

Rafting:

Terms: Port Orchard Marina Guest Moorage includes both sides of Dock G 40ft slips and 1500 feet dock space inside East & North breakwater docks or outside breakwater docks see marina layout map.

Facility Comments: Check Port Orchard Marina webpage for updated local information regarding

waterfront festivals and other events

Power: 30A,50A WiFi: Yes

Water on dock: Yes Restrooms Yes Showers: Yes

Alternative Mooring Options: Marina

Alternative Mooring Notes: Reciprocal moorage is for 24 consecutive hours, once in a 60-day period. Up to 3 boats from the same yacht club will be granted reciprocal moorage in any 24 consecutive hours. Not more than 6 boats will be granted Club moorage in any 24 consecutive hours. Not more than 10 boats will be granted club

moorage in any month.



West Seattle Yacht Club

P.O. Box 16095 Seattle, WA 98116 USA Region: Puget Sound North WA USA



Club Information

Commodore

Julie Ethier 253-631-3737

Club Contact

Phone: 206-356-7130 Scott

Email: westseattleyachtclub@gmail.com

WEB page: https://www.westseattleyachtclub.org

Local Area

Laundry: Yes Restaurants: No Transportation:

Local Marine Services

Name: Phone:

Pump-Out: Yes
Fuel: Yes
Haul-Out: No
VHF Channel:
Chandlery: No
Other Information:

Moorage

Moorage is with: Marina

GPS: 47° 39.10' N 122° 36.65' W

Location: Burke Bay on western shore of the Port

Orchard Waterway between Poulsbo + Bremerton - Guest

Dock.

Dockage: 2 slips Restricted Dates: Boater's Contact:

Contact Phone: 360-692-5498

Time Limit: 2 slips available per night. Rafting is permitted. 1 night. Maximum per yacht club is 4

boats/month.

Rafting: Not Allowed

Terms: Tie up at guest dock & check in with Harbormaster

Facility Comments:


Power: 30A WiFi: Yes

Water on dock: Yes Restrooms Yes Showers: Yes

Alternative Mooring Options: Marina

Alternative Mooring Notes: Colocated with Brownsville

Marina



Carling Yacht Club

PO BOX 271 Tacoma, WA 98401 USA Region: Puget Sound South WA USA



Club Information

Commodore

Ken Jobin

beeharley@clearwire.net

206-795-9046

Club Contact

Phone: Andy Gano 206-697-0924 (cell) / Ken Jobin 206-

795-9046

Email: timebandit@centurytel.net

WEB page: https://www.carlingyachtclub.com

Local Area

Laundry: No

Restaurants: Trillium winery will pick you up for tours. Lulu's Home port Restaurant will deliver to Marina 253-884-3013 Menu available at registration station.

Transportation:

Local Marine Services

Name: Phone:

Pump-Out: No

Fuel: No Haul-Out: No VHF Channel:

Chandlery: No

Other Information:

Moorage

Moorage is with: Marina

GPS: 47° 12.56' N 122° 45.31' W

Location: guest moorage marked by yellow bullrail. **Dockage:** 80' dock on First Come First Serve basis.

Restricted Dates:

Boater's Contact: Lynn Carr Contact Phone: 253-884-5137

Reimursement: Pay Dock master directly. Mooring reimbursable excluding power. Submit receipt with proof of membership in your club to Reciprocal Manager Andy Gano 2017 192nd AVE CT KPS Lakebay WA. 98349

Time Limit: 1/visit/year. submit receipt within 30 days of

visitation

Rafting: Required

Terms: 80' per week First come first served - No reservations accepted. Rafting is mandatory

Facility Comments: Sani-cans. Dog walk area. New

gangway for dock.

Power: 30A WiFi: Yes

Water on dock: Yes Restrooms Yes Showers: No

Alternative Mooring Options: Anchorage



Corinthian Yacht Club of Tacoma

5624 Marine View Drive Tacoma. WA 98422 USA Region: Puget Sound South WA USA



Club Information

Commodore

Kenneth St. John

kennethstjohn@gmail.com

(253) 651-9865

Club Contact

Phone:

Email: kennethstjohn@gmail.com WEB page: https://www.cyct.com

Local Area

Laundry: Yes

Restaurants: Lots of shops, restaurants, taverns,

museums, etc near.

Transportation: Trolly & buses.

Local Marine Services

Name: Phone:

Pump-Out: Yes

Fuel: Yes

Haul-Out: Yes VHF Channel: 78

Chandlery: No
Other Information:

Moorage

Moorage is with: Marina

GPS: 47° 14.772' N 122° 25.951' W

Location: on the Foss Waterway in downtown Tacoma - Dock Street Marina - all way down on west (In front of the

Glass Museum).

Dockage: Max 2 boats reciprocal.

Restricted Dates:

Boater's Contact: marina office / after hours **Contact Phone:** 253-572-2524 / 253-250-1906

Time Limit: Up to 1 night/month and 2 nights/calendar year. Reciprocal limited to 2 slips/night. Make your reservations with marina or First Come First Served.

Rafting: Not Allowed

Terms: Pay marina & get reimbursed up to 50 ft in length. Submit paid receipt with copy of yacht club membership to CYCT Tacoma at 5624 Marine View Drive, Tacoma, WA

98422. Power not reimbursed.

Facility Comments: Broadband Xpress at dock.

Power: None,30A,50A

WiFi: Yes

Water on dock: Yes Restrooms Yes Showers: Yes

Alternative Mooring Options: None



Day Island Yacht Club
2120 91st Avenue West
University Place, WA 98466 USA

Region: Puget Sound South WA USA



Club Information

Commodore

Joe Bales

jandsbales@wamail.net

253-565-5968

Club Contact

Phone: 253-565-3777

Email: info@dayislandyc.org

WEB page: https://www.dayislandyc.org

Club House

Hours:

Comments: Light House Lounge w. pool + games tables, large screen TV w DVD player, & book exchange. Covered picnic tables on the spacious deck with view of The Tacoma Narrows and the Tacoma Narrows Bridge.

Local Area

Laundry: No

Restaurants: NEW restaurant "Dock 19' good food just 1 Block North to Narrows Marina. New Brewery and Tap Room North West Brewery at same location. Steamer's (seafood) & Titlow Beach Tavern approx 1/4 mile walk. Great Golfing at Chambers Bay Links a short taxi ride away.

Transportation: Short bus/taxi ride or 1 1/2 mile walk to major shopping center w grocery + drug stores, theater, bowling, restaurants + laundry facilities. Bus/Taxi schedules avail at head of pier in phone booth.

Local Marine Services

Name: Aaron's Marine Service

Phone: 253-564-1644 **Pump-Out:** Yes

Fuel: No Haul-Out: No

VHF Channel: Not Monitored

Chandlery: Yes

Other Information: Fishing supplies + other marine maintenance and services within walking distance.

Moorage

Moorage is with: Yacht Club

GPS: 47° 14.301' N 122° 33.662' W

Location: 1 mile S of Narrows Bridge. Entrance restricted until there is a + 4 foot tide. Stay in channel to West side. There is a water depth marker on the East side of the basin as you enter the Day Island Lagoon. Keep it to your Port side on entry by the boathouses. Then keep the 3 green day marks to port on entry to the recip dock.

Dockage: 120' total - max 4 boats

Restricted Dates:

Boater's Contact: Caretaker Dale Moss

Contact Phone: 509-304-8812 (cell) or 253-564-7357

(home)

Reimursement: None Required
Time Limit: 2 nights / month / year

Rafting: Allowed

Terms: Tie up and contact Caretaker Dale located in Apartment on the Ground Floor of the Club House,to sign in. Both 20A and 30A shorepower available. Yellow line on dock indicates low water at Low Tide. Pump Out station available on dock.

Facility Comments: Gate/Clubhouse card \$10 deposit. Register withCaretaker - also get code to bathroom and Showers, both of which are located in Clubhouse basement. Information on Wi Fi access. Fresh water washdown. Tid

Power: 20A,30A

WiFi: Yes

Water on dock: Yes Restrooms Yes Showers: Yes

Alternative Mooring Options: None



Fircrest Yacht Club

P.O. Box 1972 Tacoma, WA 98401 USA Region: Puget Sound South WA USA



Point Defiance Zoo & Aquarium Ruston N 46th St Map data ©2017 Google

Club Information

Co-Commodores

Tom Tinker & Connie Dempsey commodore@fircrestyc.org 253-307-4103 Tom

Club Contact

Phone:

Email: info@fircrestyc.org

WEB page: https://www.fircrestyc.org

Local Area

Laundry: Yes

Restaurants: Anthonys Home Port Restaurant within walking distance. Groceries 1 mile by bus/ Pt. Defiance Zoo, Aquarium, & antique shops w/in walking distance.

Transportation: Tacoma Transit Bus

Local Marine Services

Name: Phone:

Pump-Out: Yes

Fuel: Yes Haul-Out: VHF Channel: Chandlery:

Other Information: Repair available in marina.

Moorage

Moorage is with: Marina

GPS: 47° 18.30' N 122° 30.69' W

Location: At Breakwater Marina in YC basin at Pt.

Defiance.

Dockage: 55' max length.

Restricted Dates:

Boater's Contact: Marina / Dockmaster

Contact Phone: 253-752-6663 / 253-722-9676 ?? Time Limit: 2 nights / 4 times per month, electricity is

extra

Rafting:

Terms: Reservation recommended. Slip assignments at

fuel dock.

Facility Comments:

Power: 30A WiFi: No

Water on dock: Yes Restrooms Yes Showers: Yes

Alternative Mooring Options: None



Gig Harbor Yacht Club

8209 Stinson Ave. — same Gig Harbor, WA 98332 USA

Region: Puget Sound South WA USA



Club Information

Commodore

Debbie Lee

debbieghyc@gmail.com

253-722-9443

Club Contact

Phone: 253-851-1807

Email:

WEB page: https://www.gigharboryc.com

Club House Hours:

Comments: May be rented

Local Area

Laundry: Yes

Restaurants: Shops & Restaurants within walking

distance.

Transportation: Local transit, (shuttle trolley, summer

only) taxi

Local Marine Services

Name: Phone:

Pump-Out: Yes

Fuel: No Haul-Out: No VHF Channel: Chandlery: No

Other Information: At nearby city guest dock

Moorage

Moorage is with: Marina

GPS: 47° 20.30' N 122° 35.30' W

Location: at the head of Gig Harbor bay just E of

Anthony's restaurant. **Dockage:** 80' total dock

Restricted Dates:

Boater's Contact: Office / Jerry Harbaugh / Gary Stoops **Contact Phone:** 253-858-2250 / 253-720-0603 / 253-509-

0197

Time Limit: 48 hours Rafting: Allowed

Terms: Gig Harbor Yacht Club has an 80' guest dock for reciprocal use at the Peninsula Yacht Basin Marina. There is a nominal charge for (30 amp) power. Arrangements for longer stays can be made through the marina owner, Jerald Harbaugh, at his going rate and upon slip availability. Jerald's hours are 0900 to 1700 7days a week. Phone / Fax 253-858-2250. Special arrangements can be made with our Commodore when a club cruise is held in the harbor for longer than two days. Power and water are available on the dock. Shower / heads are behind the office. Shops and restaurants are within walking distance. If one of our club officers or members can be of assistance to you, please feel free to contact us. We hope you enjoy your visit.

Facility Comments: Security gate lock & shower combination on Registration form in metal box on office windowsill.

Power: 30A WiFi: Yes

Water on dock: Yes Restrooms Yes Showers: Yes

Alternative Mooring Options: Anchorage



Quartermaster Yacht Club

P.O. Box 2927 — 23428 Vashon Hwy SW Vashon, WA 98070 USA

Region: Puget Sound South WA USA



Club Information

Commodore

Jeff Chale (Dolly) commodore@qyc1.org

206-910-4864

Club Contact

Phone: 206-463-3309

Email:

WEB page: https://www.qycv.org

Club House Hours:

Comments: Clubhouse deck & heads available for use. Clubhouse access subject to QYC approval - contact

Rear Commodore

Local Area

Laundry: No

Restaurants: Burton Coffee Stand, B&B & Burton Store

Near.

Transportation: Limited bus service to Vashon 5 miles

north.

Local Marine Services

Name: Phone:

Pump-Out: No

Fuel: No Haul-Out: No

VHF Channel: None monitored

Chandlerv: No

Other Information: Nearest Fuel @ Breakwater Marina in

Tacoma - 9 miles.

Moorage

Moorage is with: Yacht Club GPS: 47° 23.62' N 122° 27.84' W

Location: Vashon Island - SW Inner Quartermaster

Harbor.

Dockage: 60' (depending on tide). First come, first serve. **Restricted Dates:** Our yearly Jr. Sailing Program is between 8:45 AM and 5:00 PM, Mon thru Thurs, usually

starts 7/5 for six weeks.

Boater's Contact: Glenn McCormick, Caretaker

Contact Phone: 206-498-8348

Time Limit: Free first 48 hours & max 4 days/month. Extra days \$0.25/ft. Electricity (30 amp) is available at \$4.00 per day. On First Come, First Served basis. Plan to arrive between sunrise & sunset. Check out at noon.

Noise limit after 10 pm.

Rafting: Allowed

Terms: Reciprocal moorage is located on the inside of the two main floats toward the shore. Exercise caution at low tide, and extreme caution if the wind is up. Register at gray box at foot of ramp. Drop completed form with fees in lower gray locked box.

Facility Comments: Gate combo & key to heads in registration box. No garbage service. Respect Private property & beach north of club. Use beach to the south for your pleasure and walking your pets.

Power: 30A WiFi: No

Water on dock: Yes Restrooms Yes Showers: No

Alternative Mooring Options: Anchorage

Alternative Mooring Notes: Caretaker Glenn McCormick

on "Sara" in S-48. 206-498-8348



Shelton Yacht Club

Mailing: P.O. Box 2270 or — Physical location: 701 E Pine St. Shelton, WA 98584 USA

Region: Puget Sound South WA USA





Club Information

Commodore

Linda Shrum

Linda_Shrum@SheltonYachtClub.com

360-490-5570

Club Contact

Phone: 360-426-9476

Email: SYC@SheltonYachtClub.com

WEB page: https://www.SheltonYachtClub.com

Club House

Hours: As needed

Comments: Call in advance if want to use the clubhouse.

Call Per Nilsen at 360-229-6718 to reserve.

Local Area

Laundry: No

Restaurants: Downtown Shelton is approx 6 blocks away.

Transportation: Free bus from our parking lot during

Oysterfest.

Local Marine Services

Name: Shelton Yacht Club

Phone:

Pump-Out: Yes

Fuel: No Haul-Out: No

VHF Channel: None Chandlery: No

Other Information: Haul Out is restricted to Yacht Club

Members only....

Moorage

Moorage is with: Marina

GPS: 47° 12.835' N 123° 5.096' W

Location: Hammersley Inlet is 8 mi with currents up to 5 kn. With proper planning, a depth sounder, & care, it can be navigated without incident. Mariners are advised to

create a route, and stick to it.

Dockage: GUEST DOCK IS 113 FEET LONG AND IS

TWO SIDED ALLOWING FOR 180 FEET OF

MOORAGE. HOLDING TANK PUMP OUT TAKES UP 40

FEET.

Restricted Dates:

Boater's Contact: Wendy Smith **Contact Phone:** (360) 426-1151

Time Limit: 48 hours - Limited to one visit every 30 days

Rafting: Required

Terms: Self-registration at head of dock. There is a \$5.00 charge per night paid to The Port of Shelton. Three Power Pedestals are equipped with six 30 amp outlets. Electricity is free.

Facility Comments: WE HAVE A BRAND NEW GUEST DOCK FOR YOUR USE! Featuring a large area on the

pier for yacht club functions.

Power: 30A WiFi: Yes

Water on dock: Yes Restrooms Yes Showers: No

Alternative Mooring Options: Anchorage

Alternative Mooring Notes: Secure anchorage is available in Oakland Bay near the outside of the marina



Tacoma Yacht Club

5401 Yacht Club Drive Tacoma, WA 98407 USA Region: Puget Sound South WA USA





Club Information

Commodore

Mark Helling

mehelling@hotmail.com

253-905-5554

Club Contact

Phone: 253-752-3555

Email: info@tacomayachtclub.org

WEB page: https://www.tacomayachtclub.org

Club House

Hours: Office Open: Monday - Friday 9:30am - 5:30pm Restaurant Hours: Wed-Thurs 11am - 2pm & 5pm - 9pm Fri-Sat 11am - 2pm & 4pm - 9pm Sun 10am - 8pm.

Comments: Dining in clubhouse specialized in steak & seafood. Also salad bar & Sunday brunch (last Sunday of the month). Reservations recommended (253-752-3555). Credit Cards only.

Local Area

Laundry: No

Restaurants: Yes. Enjoy the best views of

Commencement Bay and Olympic Mountain range from

clubhouse dining or deck.

Transportation:

Local Marine Services

Name: Point Defiance Marina Public Dock

Phone: (253) 591-5325

Pump-Out: Yes

Fuel: No Haul-Out: No VHF Channel: Chandlery: No

Other Information: The Point Defiance Marina is a site located within Point Defiance Park along Commencement Bay in Tacoma, WA, in the southern portion of the greater

Seattle-Tacoma metro area.

Moorage

Moorage is with: Yacht Club

GPS: 47° 18.352' N 122° 30.732' W

Location: Tacoma Point Defiance - Slag Pile. Just beyond the breakwater to your left as you enter the marina. Reciprocal dock is "V" shaped and clearly marked.

Dockage: 100' total dock. Max 4 boats.

Restricted Dates: Friday October 28 - Friday November 4, 2016 the guest/member docks will be CLOSED due to

pile driving work.

Boater's Contact: Guard House

Contact Phone: 253-761-9399 or 253-752-3555
Time Limit: 48 hour courtesy stay. Boats overstaying

limit - \$1/foot/day, minimum \$20

Rafting: Not Allowed

Terms: Guest Moorage is just beyond breakwater to your left as you enter the marina. Complete registration envelope at Clubhouse. \$2/night power fee. Showers are located in the basement of the clubhouse and are always open. Laundry Mat located approximately 1/2 mile away.

Facility Comments: Showers are located in the basement of the clubhouse and are always open. Laundromat located approximately 1/2 mile away.

Power: 30A WiFi: Yes

Water on dock: Yes Restrooms Yes Showers: Yes

Alternative Mooring Options: Marina

Alternative Mooring Notes: Point Defiance Marina Public Dock located on the right before you reach

breakwater wall.



Three Tree Point Yacht Club

P.O. Box 98700 Des Moines, WA 98198 USA Region: Puget Sound South WA USA

Veterans D

Map data @2017 Google



Club Information

Commodore

Dave Clifford

jodaclifford@gmail.com

206-910-2859

Club Contact

Phone: 206 713-4271 Carol Jones

Email:

WEB page: https://www.ttpyc.org

Local Area

Laundry: No

Restaurants: Shore-side restaurants & shops within

walking distance.

Transportation: Metro Bus and Taxi Services

Local Marine Services

Name: CSR Des Moines Phone: 206 878-4414

Pump-Out: Yes Fuel: Yes

Haul-Out: Yes VHF Channel: Chandlery: Yes

Other Information: CSR privately-operated boat repair yard can handle virtually all of your maintenance and

repair needs.

Moorage

Des Moines

(516)

Moorage is with: Marina

GPS: 47° 24.092' N 122° 19.893' W

Location: Radio and phone calls and other

communications should be to the Des Moines Marina.

Dockage: Max. 2 slips/night. FCFS.

Restricted Dates:

Boater's Contact: Marina manager **Contact Phone:** 206-824-5700

Time Limit: 1 nights, 1 time/30 days, up to 3 nights a year. First two request per night. Free moorage only - Pay

other fees & utility charges.

Rafting: Allowed

Terms: P&GR - mail to TTPYC Attn: Treasurer **Facility Comments:** Cable Television available.

Power: 30A WiFi:

Water on dock: Yes Restrooms Yes Showers: Yes

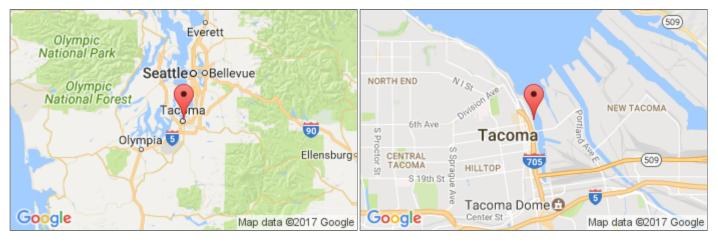
Alternative Mooring Options: None, Marina



Totem Yacht Club

5045 North Highland — Corner N 51st St; One block East of N Pearl St; Tacoma, WA 98407 USA

Region: Puget Sound South WA USA



Club Information

Commodore

Mike Holman

zboat@gmail.com

Club Contact

Phone: Ron Reding; Recip. Mngr. 253 279 0314:

r_reding@comcast.net

Email: None

WEB page: https://www.totemyachtclub.com

Club House

Hours: Open for general and Board meetings and social

activities.

Comments: Not at reciprocal moorage location. General meetings are the first Tuesday at 7:30 pm. Guests are welcome! Clubhouse is available for rental (see website).

Local Area

Laundry: Yes

Restaurants: Upscale & casual dining, shops, walking esplanade, museums and downtown are nearby.

Transportation: Free light rail in downtown nearby.

Local Marine Services

Name: Commencement Bay Marine Services

Phone: (253) 572-2666

Pump-Out: Yes

Fuel: Yes

Haul-Out: Yes

VHF Channel: None

Chandlery: No

Other Information: Most marine services and repairs.

Limited chandlery items.

Moorage

Moorage is with: Marina

GPS: 47° 15.377' N 122° 26.117' W

Location: On west side (starboard entering waterway) of Thea Foss Waterway off South end of Commencement

Bay. Marina is on right before first bridge.

Dockage: Max slip size 50 foot

Restricted Dates:

Boater's Contact: Office

Contact Phone: 253-272-4404

Time Limit: once per calendar quarter per boat

complimentary.

Rafting: Not Allowed

Terms: Assigned vacant slip. Additional space may be available; check with office. Reservations on day of arrival

only. Noon checkout.

Facility Comments: Gate Key \$20 deposit. Power

\$4.50/day. Noon check-out.

Power: 30A WiFi: Yes

Water on dock: Yes Restrooms Yes Showers: Yes

Alternative Mooring Options: Marina

Alternative Mooring Notes: Several marinas in the

waterway; other yacht clubs in the area.



Viking Yacht Club

PO Box 12053 Tacoma, WA 98412-0094 USA Region: Puget Sound South WA USA



Club Information

Commodore

Wayne Davidson waynerd5@live.com 425-413-1992

Club Contact

Phone: (425) 413-1992 Wayne Davidson - Commodore

Email: waynerd5@live.com

WEB page: https://www.thevikingyachtclub.com

Local Area

Laundry: Yes

Restaurants: Restaurant near. Basic store nearby.

Transportation: Taxi service

Local Marine Services

Name: Modutech Marine, Hylebos Marina

Phone:

Pump-Out: Yes

Fuel: No Haul-Out: No

VHF Channel: 79 or 16

Chandlery: No

Other Information: Marine repair / haul-out available. Boat yards nearby on the waterway. NE Tacoma on

Marine View Drive

Moorage

Moorage is with: Marina

GPS: 47° 16.846' N 122° 23.582' W

Location: Just inside the entrance of the Tacoma Hylebos Waterway - about 2 miles SE of Brown's Point.

Dockage: Docks & Slips. Call ahead.

Restricted Dates:

Boater's Contact: William Dillon - Manager

Contact Phone: 253-627-7676

Time Limit: 1 days Rafting: Not Allowed

Terms: Large guest dock has no power, Moorage slips have full services (call ahead). Pay at marina & fill out

reimbursement form.

Facility Comments: Small store at marina with ice and

others misc. items. **Power:** 30A,50A

WiFi: No

Water on dock: Yes Restrooms Yes Showers: Yes

Alternative Mooring Options: None



Corinthian Yacht Club of Seattle

7755 Seaview Avenue NW — Shilshole Marina V Dock Seattle, WA 98117 USA

Region: Seattle Area WA USA





Club Information

Commodore

Denny Vaughn vaughangd@aol.com

206-789-1919

Club Contact

Phone: 206-789-1919

Email: office@cvcseattle.org

WEB page: https://www.cycseattle.org

Club House

Hours: Office open Mon, Wed, Thurs, Fri 1200 to 1700, Lunch avail Mon / Bar open at 6pm Thurs & Fri night at Clubhouse all year and after racing on Wed April to early

Sept

Comments: On V dock. Visiting members of reciprocal clubs are invited to join into CYC activities which generally Thurs and Fri and following races and at other times as

indicated on the calendar of events.

Local Area

Laundry: Yes Restaurants: Yes

Transportation: Public transportation to downtown

Seattle available.

Local Marine Services

Name: Phone:

Pump-Out: Yes

Fuel: Yes

Haul-Out: Yes VHF Channel: 17 **Chandlery:** Yes

Other Information: Full Service Marina. West Marine

store nearby.

Moorage

Moorage is with: Marina

GPS: 47° 41.125' N 122° 24.22' W

Location: Go to H dock (guest & fuel) if you can't reach

harbormaster.

Dockage: 50' per boat for 2 boat max.

Restricted Dates:

Boater's Contact: After hours & guest moorage / main

office / outside Seattle

Contact Phone: 206-601-4089 (for guest moorage) / 206-

787-3006 / 800-426-7817 ext 3006

Reimursement: Reimbursement form and receipt is available at the Shilshole Bay Marina office. Turn in to

CYC on V dock for moorage reimbursement.

Time Limit: 2 nights/year. Limited to two boats per night on a first come, first served basis, based on when

paperwork is received by CYC

Rafting: Not Allowed

Terms: Use Marina Guest Slips

Facility Comments:

Power: None WiFi: Yes

Water on dock: Yes Restrooms Yes Showers: Yes

Alternative Mooring Options: None



Duwamish Yacht Club

1801 South 93rd Street Seattle, WA 98108 USA Region: Seattle Area WA USA



Club Information

Commodore

Rick Marks

Club Contact

Phone: 206-767-9330 or 206-767-2661 **Email:** duwamishyachtclub@Q.com

WEB page: https://www.duwamishyachtclub.com

Club House

Hours: (Tues/Thurs 10 - 3)

Comments: Activity area with restrooms, free showers

and coin-operated laundry.

Local Area

Laundry: Yes

Restaurants: Several restaurants and a Grocery store

are within walking distance.

Transportation: Bus stop 1/2 mile walk. About 30-45 min ride to Safeco Field, Space Needle, or Pike Place Market. Taxi fare approx \$30 to SeaTac Airport and \$10 to

Museum of Flight (or ~2 mile flat bicycle ride/walk)

Local Marine Services

Name: Delta Marine **Phone:** (206) 763-2383

Pump-Out: Yes

Fuel: No
Haul-Out: Yes
VHF Channel:
Chandlery: No

Other Information: Pump-out (no charge if using the reciprocal) on "B" dock, adjacent to reciprocal slip.

Moorage

Moorage is with: Yacht Club

GPS: 47° 31.192' N 122° 18.447' W

Location: On Duwamish River - Approx. 45 min cruise time up river from Elliott Bay 1/2 mile past the 14th Ave. bridge. Listen to VHF 14 for bridge closures. Approach w. incoming tide. Beware fishing nets Sept. thru Dec.

Dockage: 45'
Restricted Dates:

Boater's Contact: Cathy Reed Contact Phone: (206) 767-9330 Time Limit: 3 nights in 30 day period

Rafting: Not Allowed

Terms: One 45' side-tie at End of "B" dock, adjacent to pumpout. If desired, water and 30 amp power are available at the dock for \$3.00 per night. Registration kiosk with utilities payment envelopes and gate/clubhouse key is at the foot of the ramp on "B" dock.

Facility Comments: Register at Kiosk + get dock/main

gate/clubhouse key.

Power: 30A WiFi: No

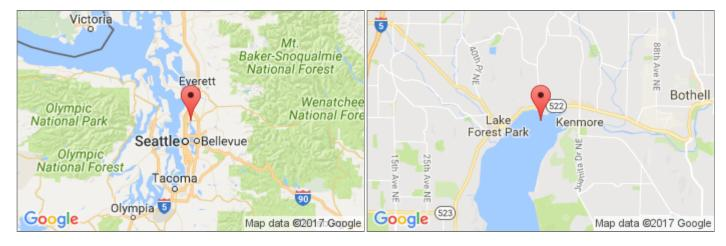
Water on dock: Yes Restrooms Yes Showers: Yes

Alternative Mooring Options: None



Hidden Harbor Yacht Club

319 Nickerson Street #194 Seattle, WA 98109 USA Region: Seattle Area WA USA



Club Information

Commodore

Mary Scott

scottlodge@comcast.net

425-614-3719

Club Contact

Phone: 206-218-5476

Email: jpaulquinn@gmail.com

WEB page: https://www.hhycseattle.com

Local Area

Laundry: Yes Restaurants: Transportation:

Local Marine Services

Name: Phone:

Pump-Out: Yes

Fuel: Yes Haul-Out: No VHF Channel: Chandlery: Yes

Other Information: There is a gas fuel dock just to the east (Northlake Marina). Easy walk to groceries, drug store, restaurants, and banks. Take a sight seeing flight on Kenmore Air or a dingy ride up the Sammamish river.

Moorage

Moorage is with: Marina

GPS: 47° 45.30'N 122° 15.776'W

Location: Lake Washington Latitude 47-45.30 and

longitude 122-15.775

Dockage: 2 boats any of any size

Restricted Dates:

Boater's Contact: Victor Portolese - Rear Commodore

Contact Phone: 206.799.5855

Time Limit: 48 hours of free moorage per 30 day period (max 10 days per year per boat)- two boats moor on the

pier just west of the pump out

Rafting: Allowed

Terms: Check in with the harbor master

Facility Comments: Sparse, but great location for visiting

north end of lake Washington

Power: 30A,50A

WiFi: No

Water on dock: No Restrooms Yes Showers: No

Alternative Mooring Options: None

Alternative Mooring Notes: Overnight anchoring in Lake Union and Lake Washington prohibited with the exception

of Andrew's Bay next to Seward Park.



Puget Sound Yacht Club

2321 North Northlake Way — 2321 North Northlake Way Seattle, WA 98103 USA

Region: Seattle Area WA USA





Club Information

Commodore

Bob Josephson

rajosephson@gmail.com

Club Contact

Phone: Call Dockmaster 206 595 6351

Email:

WEB page: https://www.pugetsoundyc.org

Club House

Hours: Call in advance

Comments: Reciprocal visitors welcome to use 2nd floor

deck

Local Area

Laundry: Yes

Restaurants: Yes. A map for the surrounding area listing facilities and key points of interest is posted in the kiosk.

Transportation: Cab or Burke Gillman bike trail. Also there are a number of Restaurants at the south end of Lake Union you can dinghy to.

Local Marine Services

Name: Dunato's Boat Yard next door

Phone: 206 547 7852
Pump-Out: Yes
Fuel: Yes
Haul-Out: Yes
VHF Channel:

Chandlery: Yes

Other Information: Fuel and pump out is available about 1 mile to the west by Fremont Bridge, Morrison's North Star Marina 206 284 6600 Fisheries Supply is a 5 minute

walk to west via bike trail.

Moorage

Moorage is with: Yacht Club GPS: 47° 38.94' N 122° 19.81' W

Location: Lake Union - East of Gasworks Park **Dockage:** Up to 55' with some overhang Also

Dockmaster will move a member's boat or allow moorage

to a members boat.

Restricted Dates: Opening Day Fourth of July

Boater's Contact: Dockmaster: Pat Hansen on Midnight

Sun

Contact Phone: 206 595 6351

Time Limit: 2 days. 4 days/4 month period. Max 2 boats/YC. 12 days/calendar year. Extra days at \$0.50/ft/day.

Rafting: Allowed

Terms: East side of dock with red cap rail. Register @ kiosk next to flagpole. Power \$3 per day. Secondary reciprocal moorage may be assigned by the dockmaster in a vacant member slip.

Facility Comments: Power is \$3 per day. Gate combination and gate card in registration envelopes. Access to some facilities through Dockmaster. Ice machine behind kiosk.

Power: 30A WiFi: No

Water on dock: Yes Restrooms Yes Showers: Yes

Alternative Mooring Options: None

Alternative Mooring Notes: Contact dockmaster to raft

or move a boat



Queen City Yacht Club

2608 Boyer Avenue East Seattle, WA 98102 USA Region: Seattle Area WA USA

LAURELHURST

MADISON PARK

Map data @2017 Google

520)



Club Information

Commodore

Dave Bedner

commodore@queencity.org

206-709-2000

Club Contact

Phone: 206-709-2000

Email: queencity@queencity.org
WEB page: https://www.queencity.org

Club House

Hours: Office 1000 - 1600 weekdays. Clubhouse

frequently open in evening for events.

Comments: Friday lunches & Saturday & Sunday

breakfasts served.

Local Area

Laundry: Yes

Restaurants: Small grocery & deli 3 blocks W of club.

Many restaurants w/in 1 - 2 miles of the club.

Transportation: Bus to downtown Seattle stops at club's

front door.

Local Marine Services

Name: Phone:

Pump-Out: Yes

Fuel: No Haul-Out: No VHF Channel: Chandlerv: No

Other Information: Fuel & repair facilities located in Lake

Union. Pumpout between docks 1 and 2.

Moorage

Moorage is with: Yacht Club

GPS: 47° 38.60' N 122° 18.90' W

Location: SW Portage Bay (between Lake Union & Lake

Washington). Adjacent to SR 520 freeway viaduct.

Dockage: 100ft.
Restricted Dates:

Boater's Contact: Clubhouse Manager

Contact Phone: 206-709-2000 Time Limit: 5 days/month

Rafting: Allowed

Terms: South side of Dock 3 (in 4 - 6 ft of water). Register at Kiosk under first covered moorage area. At the kiosk you will find a letter of welcome that will include the access codes for the Dock3 gate and clubhouse.

Facility Comments: Heads & showers open 800 to 1800. Minimum utility fee \$4 / night. Laundry left of clubhouse

main doors. See office for WiFi password.

Power: 30A WiFi: Yes

Water on dock: Yes Restrooms Yes Showers: Yes

Alternative Mooring Options: None



Seattle Singles Yacht Club

2442 NW Market Street #432 — Ballard Elks, 6411 Seaview Ave NW Seattle, WA 98117 USA

Region: Seattle Area WA USA





Club Information

Commodore

Jeff Winslow

commodore@SeattleSinglesYC.com

206-250-1903

Club Contact

Phone:

Email: info@SeattleSinglesYC.com

WEB page: https://www.SeattleSinglesYC.com

Local Area

Laundry: Yes Restaurants: Yes

Transportation: Bus or Taxi

Local Marine Services

Name: Phone:

Pump-Out: Yes Fuel: Yes Haul-Out: Yes VHF Channel: 17

Chandlery: Yes

Other Information: Chandlery and ship store close by

Ballard is within walking distance

Moorage

Moorage is with: Marina

GPS: 47° 39.515 N 122° 22.690 W

Location: Fisherman's Terminal, Lake Washington Ship

Canal, Seattle

Dockage: Large yachts, but only 40' is reimbursed

Restricted Dates:

Boater's Contact: Harbormaster, 24 hours phone / Main

office

Contact Phone: 206-787-3395

Reimursement: See

http://seattlesinglesyc.com/reciprocals/

Time Limit: See http://seattlesinglesyc.com/reciprocals/

Rafting: Not Allowed

Terms: see Fisherman's Terminal Harbormaster

Facility Comments:

Power: 30A WiFi: No

Water on dock: Yes Restrooms Yes Showers: Yes

Alternative Mooring Options: Marina

Alternative Mooring Notes: Shilshole Bay Marina is

nearby, just outside the locks.



Tyee Yacht Club - Seattle

P.O. Box 17036 — 3229 Fairview Ave. East Seattle, WA 98107-0736 USA

Region: Seattle Area WA USA



Club Information

Commodore

Peter Ricks 253-377-0649

Club Contact

Phone: 253-377-0649

Email: info@tyeeyachtclub.org

WEB page: https://www.tyeeyachtclub.org

Club House
Hours: not open

Comments: Private. TYC founded in 1946.

Local Area

Laundry: No

Restaurants: Several excellent restaurants within 2 blocks. U-district shopping area, Queen City, and Seattle

Yacht Club are within a mile or so.

Transportation:

Local Marine Services

Name: Phone:

Pump-Out: Yes Fuel: Yes

Haul-Out: Yes VHF Channel: Chandlery: Yes

Other Information: Fuel near. Pump out at Morrison's

Fuel Dock

Moorage

Moorage is with: Yacht Club

GPS: 47° 39.04' N 122° 19.40' W

Location: NE end of Lake Union just before the freeway bridge. Clubhouse & dock are clearly visible from the water. Approx. 35 min. from Gov't Locks at the 7 knot speed limit.

Dockage: (1) 30' slip & (1) 40' slip

Restricted Dates:

Boater's Contact: Peter Ricks **Contact Phone:** 253-377-0649

Time Limit: 3 days - call to extend. Power \$5

Rafting: Allowed

Terms: Charge \$5 per night The floating dinghy dock in

front of clubhouse is for members only.

Facility Comments: Padlock combination is the year that TYC was founded. Gates to the streets are locked at all times. Water on dock is turned off during freezing

wheather.

Power: 30A WiFi: No

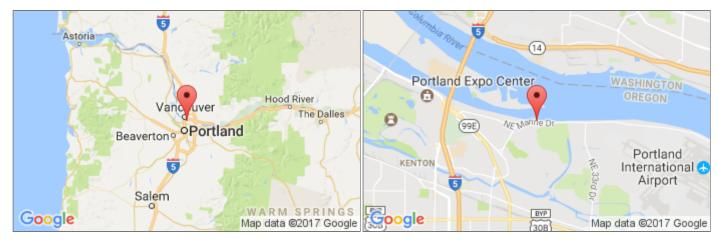
Water on dock: Yes Restrooms No Showers: No

Alternative Mooring Options: None



Portland Yacht Club

1241 NE Marine Dive Portland, OR 97211 USA Region: Portland Area OR USA



Club Information

Commodore

Dave Simonson

Club Contact

Phone: 503-285-1922 Office Email: admin@portlandyc.com

WEB page: https://www.portlandyc.com

Club House

Hours: The Clubhouse is open Mon/Tues/Thurs/Fri/Sat 0800-2000 Wed 0800-1900 Sun 0900-1800. Office hours

weekdays 0900-1700.

Comments: Bar & Dining room. Ice. Sat. Lunch &

BBQ/cookout every other Fri. night.

Local Area

Laundry: No

Restaurants: Restaurants, groceries, & shopping a

dinghy ride away.

Transportation: Taxi & rental car available.

Local Marine Services

Name: Sells Marine **Phone:** (503) 285-3838

Pump-Out: Yes

Fuel: Yes Haul-Out: Yes VHF Channel: none Chandlery: No

Other Information: Pump-out between M & N.

(members, reciprocals only) Chandlery at Sexton's across

the channel on Tomahawk island.

Moorage

Moorage is with: Yacht Club

GPS: 45° 36.043' N 122° 39.114' W

Location: Mile #104 - Portland Harbor North **Dockage:** Max. 10 boats with 60' max. length.

Restricted Dates:

Boater's Contact: Office / Reservations

Contact Phone: 503-285-1922 / 503-735-0632 **Time Limit:** 3 nights (10 days/any 60 day period).

\$10/day after.

Rafting: Not Allowed

Terms: Reservations: Call YC office or

office@portlandyc.com

Facility Comments: Dropbox. Key card \$50 deposit.

Laundry a dinghy ride away to Jantzen Bay.

Power: 30A,50A

WiFi: No

Water on dock: Yes Restrooms Yes Showers: Yes

Alternative Mooring Options: Anchorage

Alternative Mooring Notes: Channel in front of club

house. 15-25 feet of water.



Rose City Yacht Club

3737 NE Marine Drive Portland, OR 97211 USA Region: Portland Area OR USA



Club Information

Commodore

Dave Reilly

cascadetamera@gmail.com

503-347-5464

Club Contact

Phone: 503-282-2049

Email:

WEB page: https://rosecityyachtclub.org

Club House

Hours: day time, need key other hours

Comments: Full kitchen, bathrooms, & trading library.

Join in social events or meetings.

Local Area

Laundry: No

Restaurants: Salty's fine dining adjacent to moorage.

The Sextant Bar and Galley. The Deck.

Transportation: Bus within walking distance. Or Taxi

service.

Local Marine Services

Name: Schooner Creek Boat Works

Phone: 503-735-0569

Pump-Out: No Fuel: No

Haul-Out: Yes VHF Channel: Chandlery: Yes

Other Information: Fuel, Pump-Out, & maintenance available at Donaldson's Marina next to RCYC. Rogers

Marine for electronic issues.

Moorage

Moorage is with: Yacht Club

GPS: 45° 36.084' N 122° 37.576' W

Location: RCYC docks on Columbia River - Mile # ____.

West of the I-205 Bridge. **Dockage:** 500' guest dock.

Restricted Dates:

Boater's Contact: Loren Beach - Port Captain

Contact Phone: 503-244-0004
Time Limit: Up to 1 week
Rafting: Not Allowed

Terms: Contact before arrive. No power except in slips.

Facility Comments: See clubhouse info.

Power: 30A WiFi: Yes

Water on dock: Yes Restrooms Yes Showers: Yes

Alternative Mooring Options: None



Tomahawk Bay Yacht Club

5137 SW Martha Street Portland, OR 97221-1836 USA Region: Portland Area OR USA



Club Information

Commodore

Nick Gobble

Club Contact

Phone: Commodore Nick Gobble 805-441-1298

Email: commodore@tbycportland.com
WEB page: https://www.tbycportland.com

Local Area

Laundry: Yes

Restaurants: Numerous restaurants, bars, & coffee shops. Safeway 1 mile from marina. Many other shops

within 1.5 miles.

Transportation: Taxi & mas transit service available to Portland & Vancouver. 10-15 minutes to Portland Int'l

Airport & close access to I-5 Interstate.

Local Marine Services

Name:

Phone:

Pump-Out: Yes

Fuel: Yes

Haul-Out: Yes VHF Channel:

Chandlery: Yes
Other Information:

Moorage

Moorage is with: Marina

GPS: 45° 36.35' N 122° 39.48' W

Location: Columbia Crossings @ Tomahawk Bay Marina

at NE end of Hayden Island.

Dockage: 8 different sized slips

Restricted Dates:

Boater's Contact: Harbormaster / ???

Contact Phone: 503-283-2444

Time Limit: 1 night

Rafting:

Terms: Make reservations for reciprocals by email w.

Commodore (see website).

Facility Comments: Key deposit for gate.

Power: 30A WiFi: Yes

Water on dock: Yes Restrooms Yes Showers: Yes

Alternative Mooring Options: None



Tyee Yacht Club - Portland

2929 NE Marine Drive Portland, OR 97211 USA Region: Portland Area OR USA



Club Information

Commodore

Ken Brown 503-913-5092

Club Contact

Phone: 503-284-4772

Email:

WEB page: https://http://www.tyeeyc.com/

Club House Hours:

Comments: Kitchen facilities available.

Local Area

Laundry: No

Restaurants: Sextant's Bar & Galley & Salty's Restaurant within walking distance. Safeway & shopping mall near. **Transportation:** Transportation to shops can be arranged.

Local Marine Services

Name: Phone:

Pump-Out: Yes

Fuel: Yes Haul-Out: Yes VHF Channel: Chandlery: Yes

Other Information: Fuel dock on Row 5. Rogers Marine Electronics, various mechanical shops near. Dry dock.

Moorage

Moorage is with: Yacht Club

GPS: 45° 36' 075" N 122° 37' 972" W

Location: Hayden Island (East) Portland - Mile # ____ of

Columbia River.

Dockage: 100' at clubhouse & 50' each Rows 1, 2, 3, 4.

Restricted Dates:

Boater's Contact: Caretaker Vern Canfield **Contact Phone:** 503-654-9000 or 503-284-4772

Time Limit: 72 hours **Rafting:** Not Allowed **Terms:** Clubhouse dock.

Facility Comments: Outdoor BBQ, Cocktail Ice, &

electricity free.

Power: 30A

WiFi: No

Water on dock: Yes Restrooms Yes Showers: Yes

Alternative Mooring Options: None



Willamette Sailing Club

P.O. Box 69385 — 6336 S.W. Beaver Avenue Portland, OR 97239 USA

Region: Portland Area OR USA



Club Information

Commodore

Mark Sandifer

commodore@willamettesailingclub.com

Club Contact

Phone: 503-246-5345

Email: office@willamettesailingclub.com

WEB page: https://http://www.willamettesailingclub.com/

Club House
Hours: varies

Comments: Floating Clubhouse

Local Area

Laundry: No Restaurants: No

Transportation: on bus route- 10 mins from downtown

Local Marine Services

Name: Phone:

Pump-Out: No Fuel: No

Haul-Out: No

VHF Channel: none Chandlery: No

Other Information: No

Moorage

Moorage is with: Yacht Club

GPS: 45° 28.71' N 122° 40.19' W

Location: contact info

Dockage: call office for assignment

Restricted Dates:

Boater's Contact: David Valentine Contact Phone: 503-246-5345 Time Limit: Up to two weeks

Rafting: Not Allowed

Terms: acceptable location to place boats without

assigned moorage is the South side of the launching ramp.

Facility Comments:

Power: None WiFi: No

Water on dock: No Restrooms Yes Showers: Yes

Alternative Mooring Options: None



Willamette Yacht Club

1521 N. Janzen Beach #199 — 1111 NE Tomahawk Island Dr. Portland, OR 97217 USA

Region: Portland Area OR USA





Club Information

Commodore

Drew Roberts 503-307-7472

Club Contact

Phone: Austin Mack 503-690-0804 / 503-307-7472 Drew

Roberts

Email: wycfltcapt@msn.com - Garry Bishop
WEB page: https://http://www.willametteyc.org

Club House Hours:

Comments: Located on "K" row.

Local Area

Laundry: Yes Restaurants: No Transportation:

Local Marine Services

Name: Phone:

Pump-Out: Yes

Fuel: Yes Haul-Out: Yes

VHF Channel: none monitored.

Chandlery: Yes

Other Information: Fuel, Haul-out, and Chandlery are

near.

Moorage

Moorage is with: Marina

GPS: 45° 36.34' N 122° 39.47' W

Location: Columbia Crossings @ Tomahawk Bay

Marina - 2 miles upriver from I-5 bridge.

Dockage: "L" Dock **Restricted Dates:**

Boater's Contact: Harbormaster **Contact Phone:** 971-255-8055

Time Limit: 1 week Rafting: Allowed

Terms: nominal charge / night

Facility Comments:

Power: 30A WiFi: Yes

Water on dock: Yes Restrooms Yes Showers: Yes

Alternative Mooring Options: Anchorage
Alternative Mooring Notes: Poor holding since

anchorage if Columbia R.



Cathlamet Yacht Club

P.O. Box 665 Cathlamet, WA 98612 USA Region: Columbia River WA USA



Club Information

Commodore

Allen Bennett

allenbennett@centurytel.net

360-849-4424

Club Contact

Phone: See website first for contacts or 360-849-4438

Chuck Norton

Email: cathlametyachtclub@gmail.com
WEB page: https://cathlametyachtclub.org

Local Area

Laundry: Yes

Restaurants: Yes. Full grocery, liquor, hardware, restaurants & other services avail. in Cathlamet.

Transportation:

Local Marine Services

Name: Phone:

Pump-Out: Yes

Fuel: Yes Haul-Out: No

VHF Channel: 16 or 68

Chandlery: No

Other Information: rental cabins, yurts and RV hookups

at the marina

Moorage

Moorage is with: Marina

GPS: 46° 12.35' N 123° 23.20' W

Location: Columbia River - Mile #38 (26 miles from

Columbia R Bar)

Dockage: Lots of room

Restricted Dates:

Boater's Contact: Jackie Lea **Contact Phone:** 360-795-3501

Time Limit: 1 night / 2 weeks. FCFS.

Rafting: Allowed

Terms: Double slips and side ties - cleats. Pay for power.

Some 50A also available.

Facility Comments:

Power: 30A WiFi: Yes

Water on dock: Yes Restrooms Yes Showers: Yes

Alternative Mooring Options: None



Longview Yacht Club

P.O. Box 1730 Longview, WA 98632 USA Region: Columbia River WA USA



Club Information

Commodore

Steve Hixson

shixson@cascadenetworks.net

360-430-4001

Club Contact

Phone: 360-425-9377 Email: dandd@cni.net

WEB page: https://www.lyc1932.org

Club House

Hours:

Comments: Physical Address 6021 Willow Grove Rd,

Longview. (No mail receptacle.)

Local Area

Laundry: No
Restaurants: No
Transportation: None

Local Marine Services

Name: Phone:

Pump-Out: No Fuel: Yes Haul-Out: Yes VHF Channel: Chandlerv: No

Other Information: Pump out available 1/4 Mi. West at

Willow Grove Boat Launch

Moorage

Moorage is with: Yacht Club

GPS: 46° 10.077' N 123° 02.956' W

Location: Protected channel near Fisher Island.

Dockage: four slips, but would try to accommodate larger

groups

Restricted Dates:

Boater's Contact: Port Captain Dave Williams

Contact Phone: 360-425-0887 (H) 360-431-5309 (cell),

360-423-7458 (shop), 360-425-9377 (YC)

Time Limit: 2 nights Rafting: Allowed

Terms: Mooring on sides of clubhouse or boathouse. **Facility Comments:** Fuel and Ice are also available.

Power: 30A WiFi: Yes

Water on dock: Yes Restrooms Yes Showers: Yes

Alternative Mooring Options: None



Yakima Valley Boat Club

P.O. Box 10565 — (Rimrock Lake, WA) Yakima, WA 98909 USA Region: Other WA USA





Club Information

Commodore

John Slavens 509 949-4959

Club Contact

Phone: 509.823.7710 Email: difalcod@yahoo.com

WEB page: https://http://www.yakimavalleyboatclub.org

Club House

Hours: Quiet hours observed 10 PM to 8 AM.

Comments: Our Club Property is on Rimrock Lake, north of the Bear Cove Cabins, in the Wenachee national Forest. Call in advance for directions and gate

combination.

Local Area

Laundry: No

Restaurants: The Cove Resort & Rimrock Resort have RV camping, Cabin rental, boat launch, & moorage. Rimrock has boat rentals & groceries (Thr - Mon.)

Transportation: N/A

Local Marine Services

Name: Phone:

Pump-Out: No Fuel: Yes Haul-Out: No VHF Channel: Chandlery: No

Other Information: Fuel available at Rimrock Resort across lake Thursday - Monday, or in emergency.

Moorage

Moorage is with: Yacht Club

GPS: 46 ° 38.121' N 121 ° 10.150' W

Location: Rimrock Lake: a beautiful place to boat, camp, fish, swim, water ski, hike, bike, sail, and to watch your children gain outdoor experiences as they grow up. Summer memories that last a life time.

Dockage: Moorage available summer months only. Google map may show photo taken in the winter when our docks are on the beach. See our website for summer photos.

Restricted Dates: Rimrock Lake is seasonal. Our season is generally May through August, but this is dependent upon the water level of the lake.

upon the water level of the lake.

Boater's Contact: Dockmaster, Lisa Griffith

Contact Phone: 509-966-7133

Time Limit: Rafting: Allowed

Terms: Tie up in any slip not marked reserved. Check-in

with dockmaster or any member present.

Facility Comments: Docks, Swiming, Fishing, Picnic shelter & Picnic tables, Horsehoes, Fire-pits & Firewood, Rustic Restrooms, Tent sites, Free parking outside gate (No RVs), The USFS restricts parking to 14 days.

Power: None WiFi: No

Water on dock: No Restrooms Yes Showers: No

Alternative Mooring Options: None

Alternative Mooring Notes: Anchor in our cove off our docks (trip line recommended) Marinas nearby. No campers or motor homes but sites are available nearby.